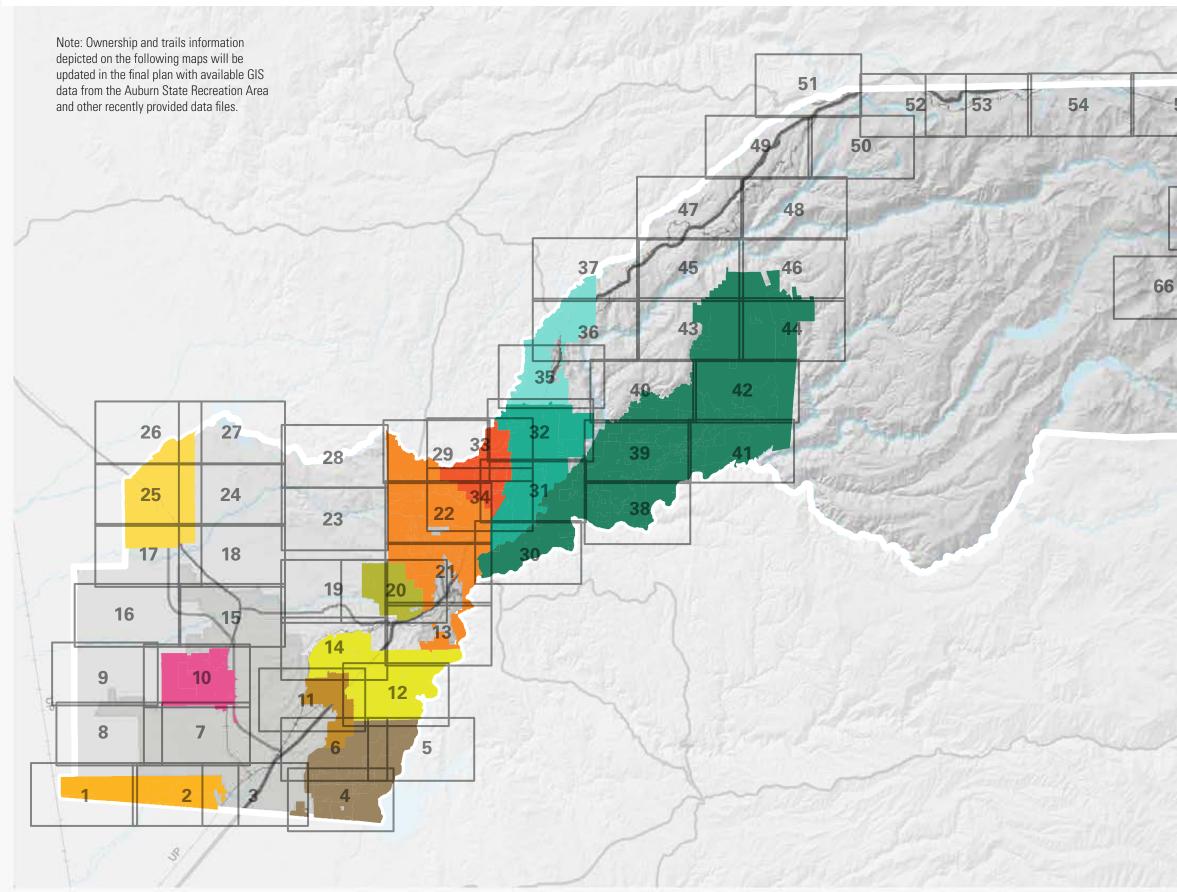
APPENDIX D | Atlas Map Enlargements

COMMUNITY PLAN MAP



0.3

56

63

64

65

59

62

57

LAKE

TAHOE

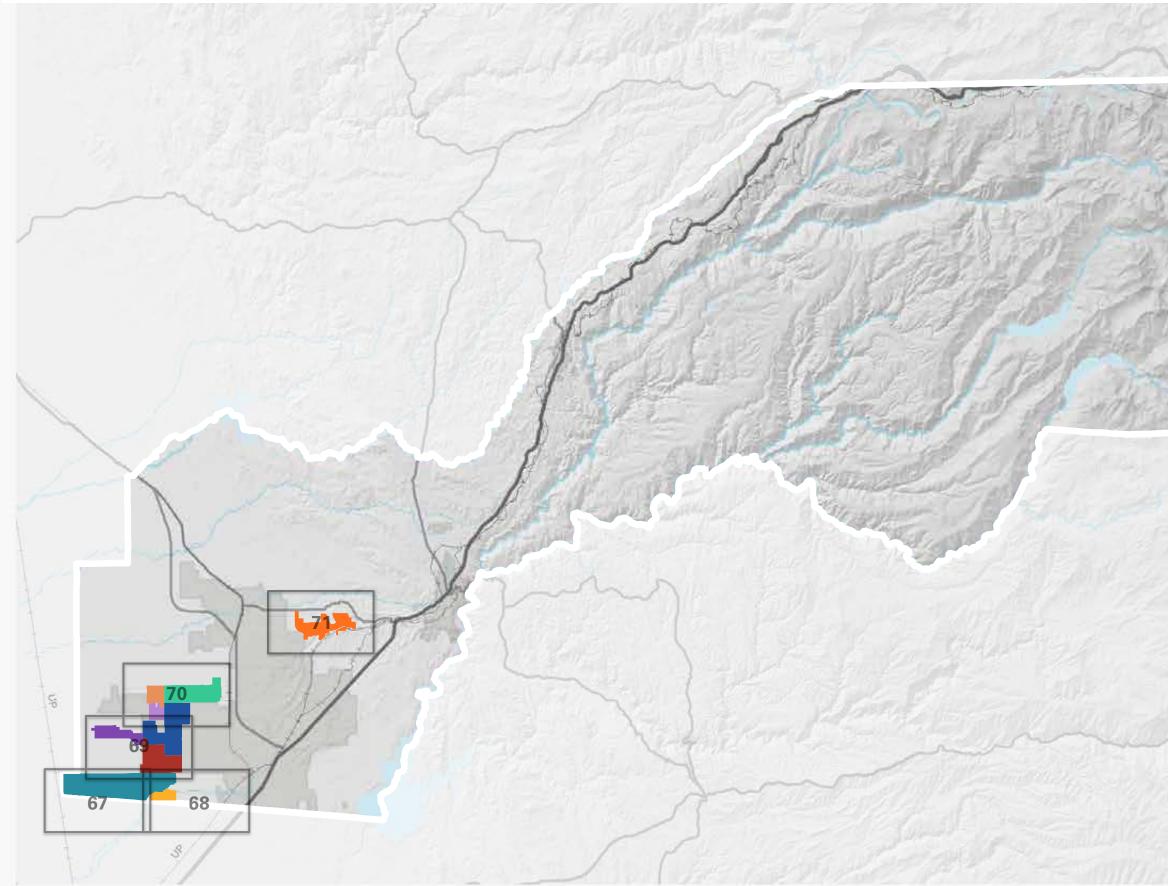
60

55

58

LEGEND
Alpine Meadows Community Plan, North Tahoe Community Plan, Tahoe City Area General Plan, West Shore Area General Plan
Auburn/Bowman Community Plan
Colfax Community Plan
Dry Creek West Placer Community Plan
Foresthill Divide Community Plan
Granite Bay Community Plan
Horseshoe Bar/Penryn Community Plan
Martis Valley Community Plan
Meadow Vista Community Plan
Ophir General Plan
Sheridan Community Plan
Olympic Valley Community Plan
Sunset Industrial Area Plan
Town of Loomis
Weimar/Applegate/Clipper Gap General Plan
NORTH 0 .5 MI. 1 MI. 2 MI.

SPECIFIC PLAN MAP

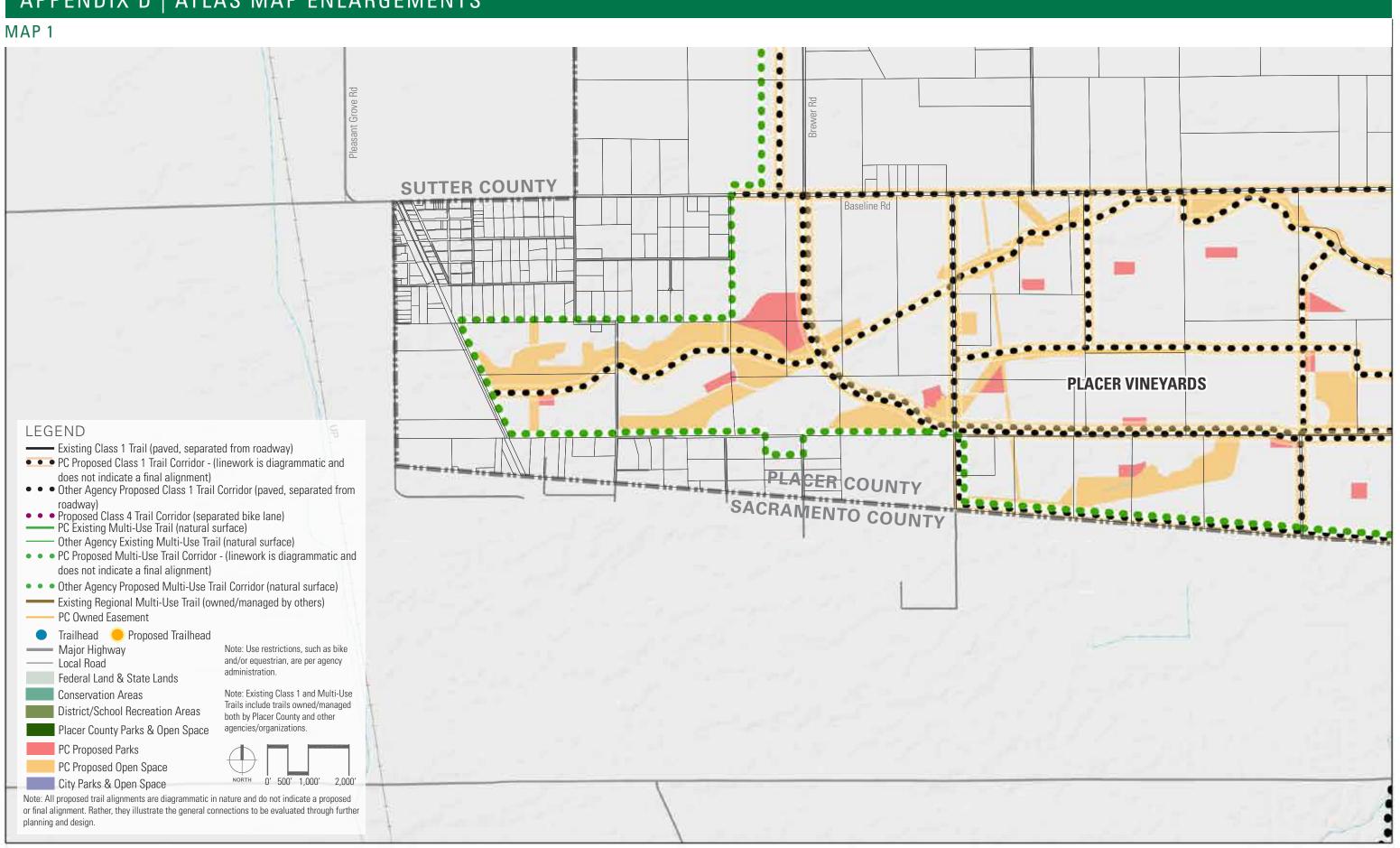


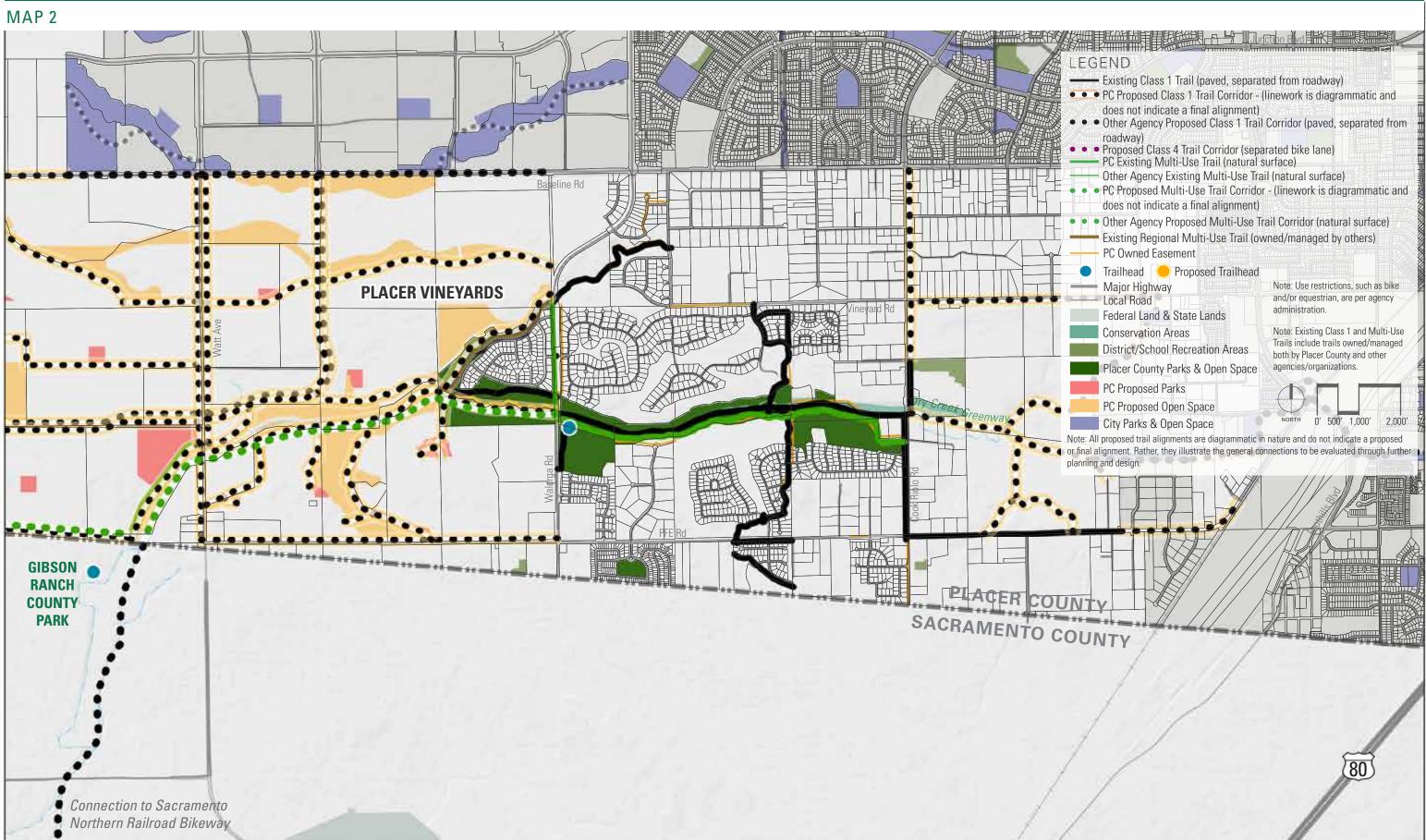
LAKE TAHOE

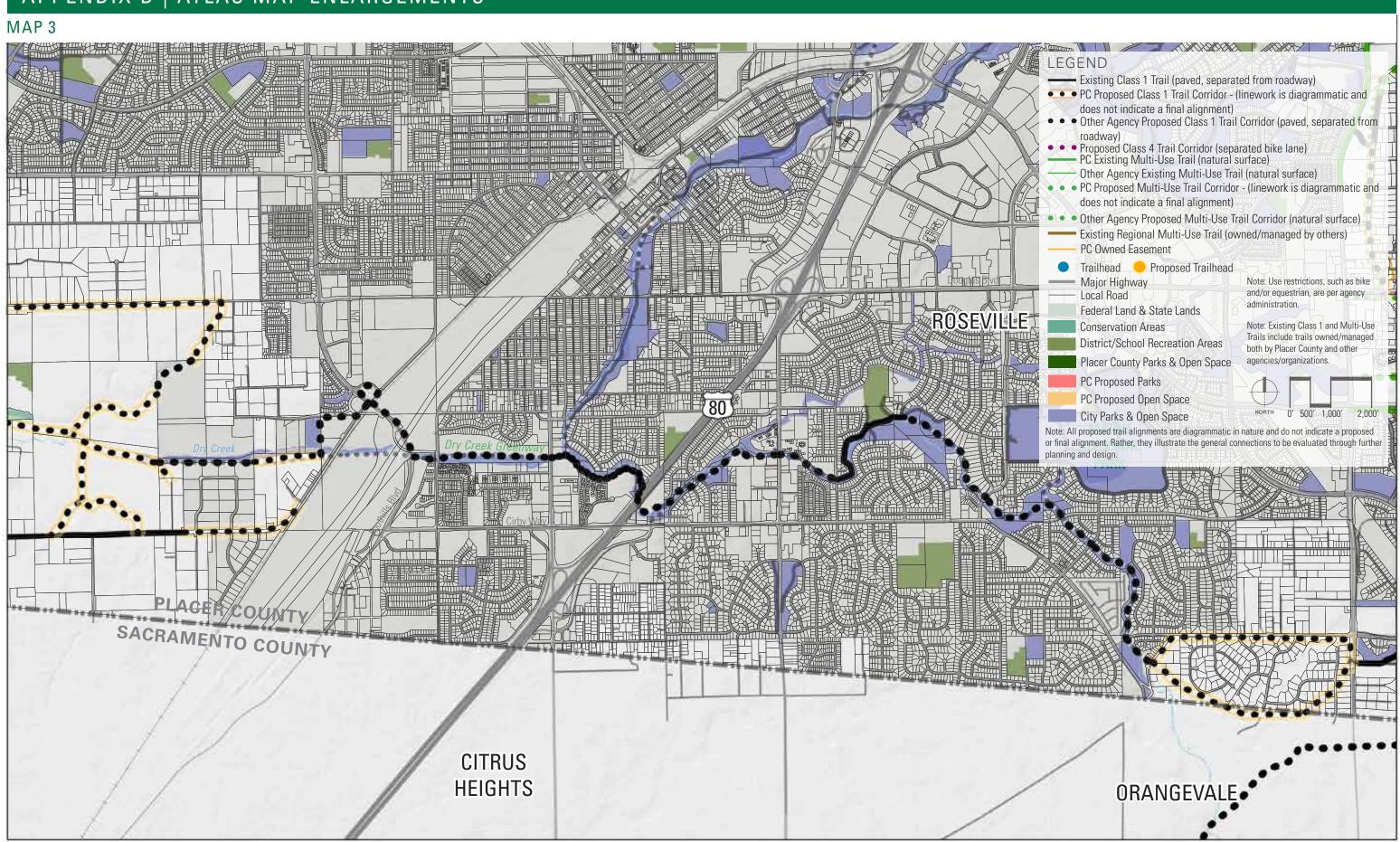
73

LEGEND

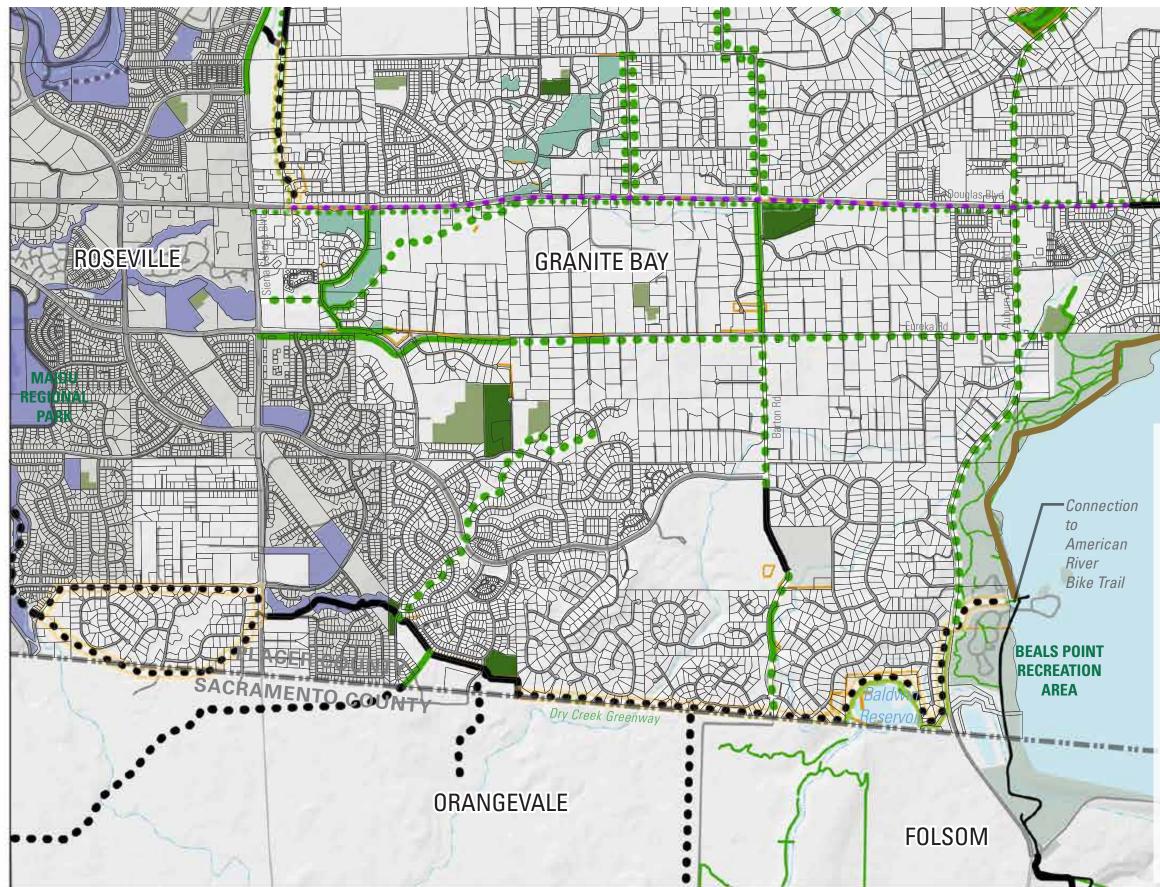
	Bickford Ranch Specific Plan
	Brookfield Specific Plan
	Creekview Specific Plan
	Martis Valley West Parcel Specific Plan
	Morgan Knolls
	Placer Ranch Specific Plan
	Placer Vineyards Specific Plan
	Regional University
	Riolo Vineyards Specific Plan
	Sierra Vista Specific Plan
	The Village at Olympic Valley Specific Plan
	West Roseville Specific Plan
NORTH	





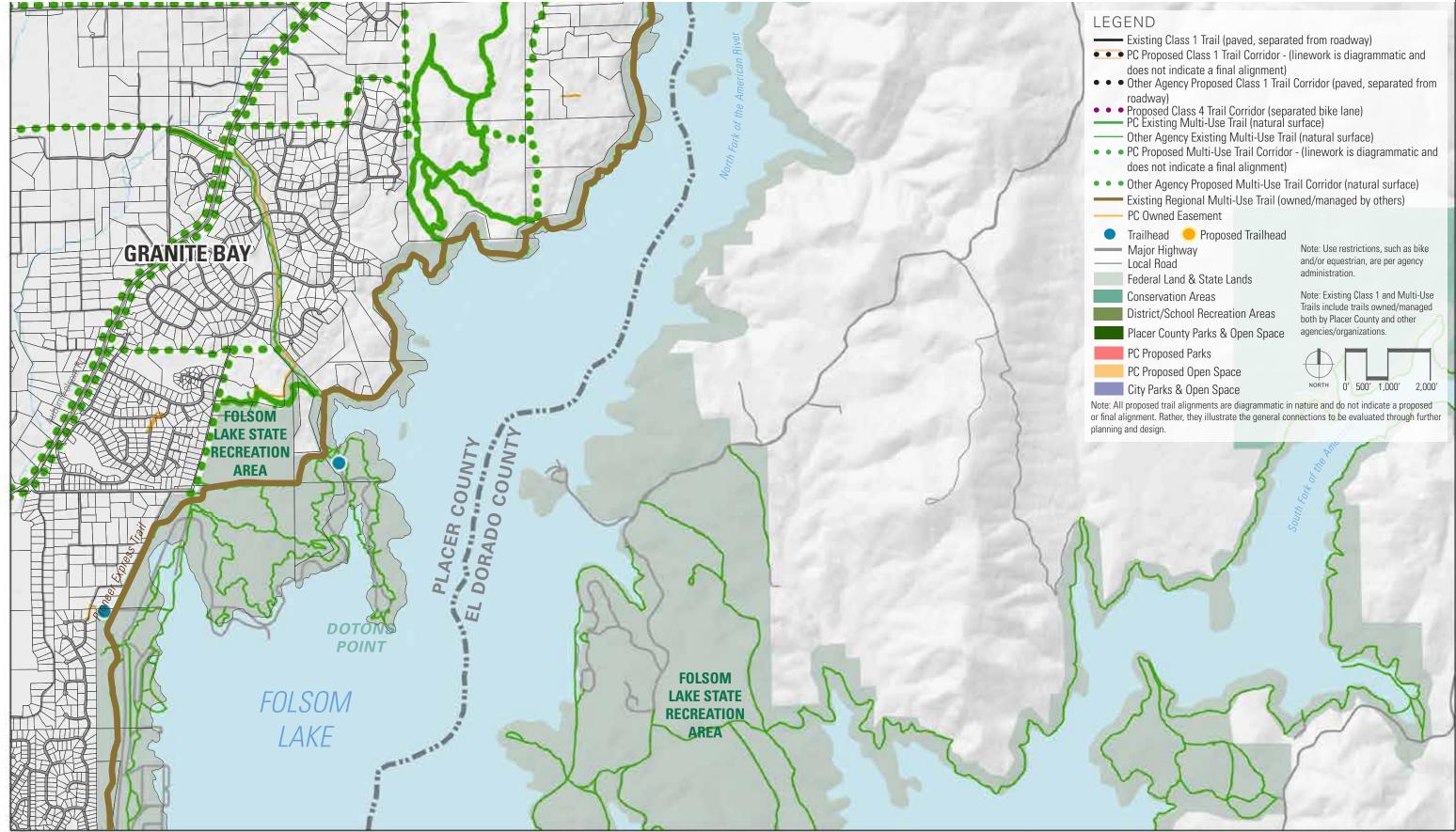


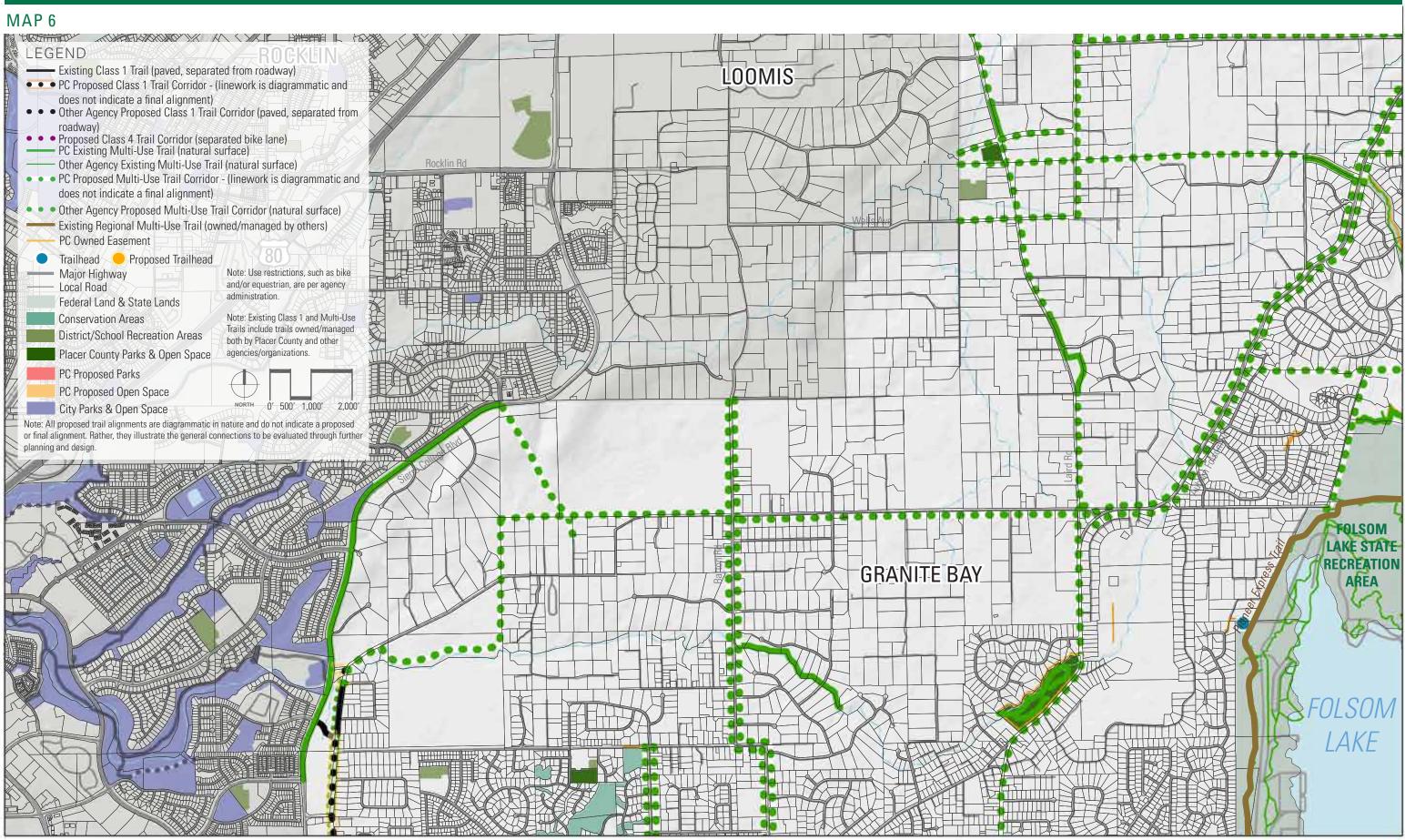
MAP 4

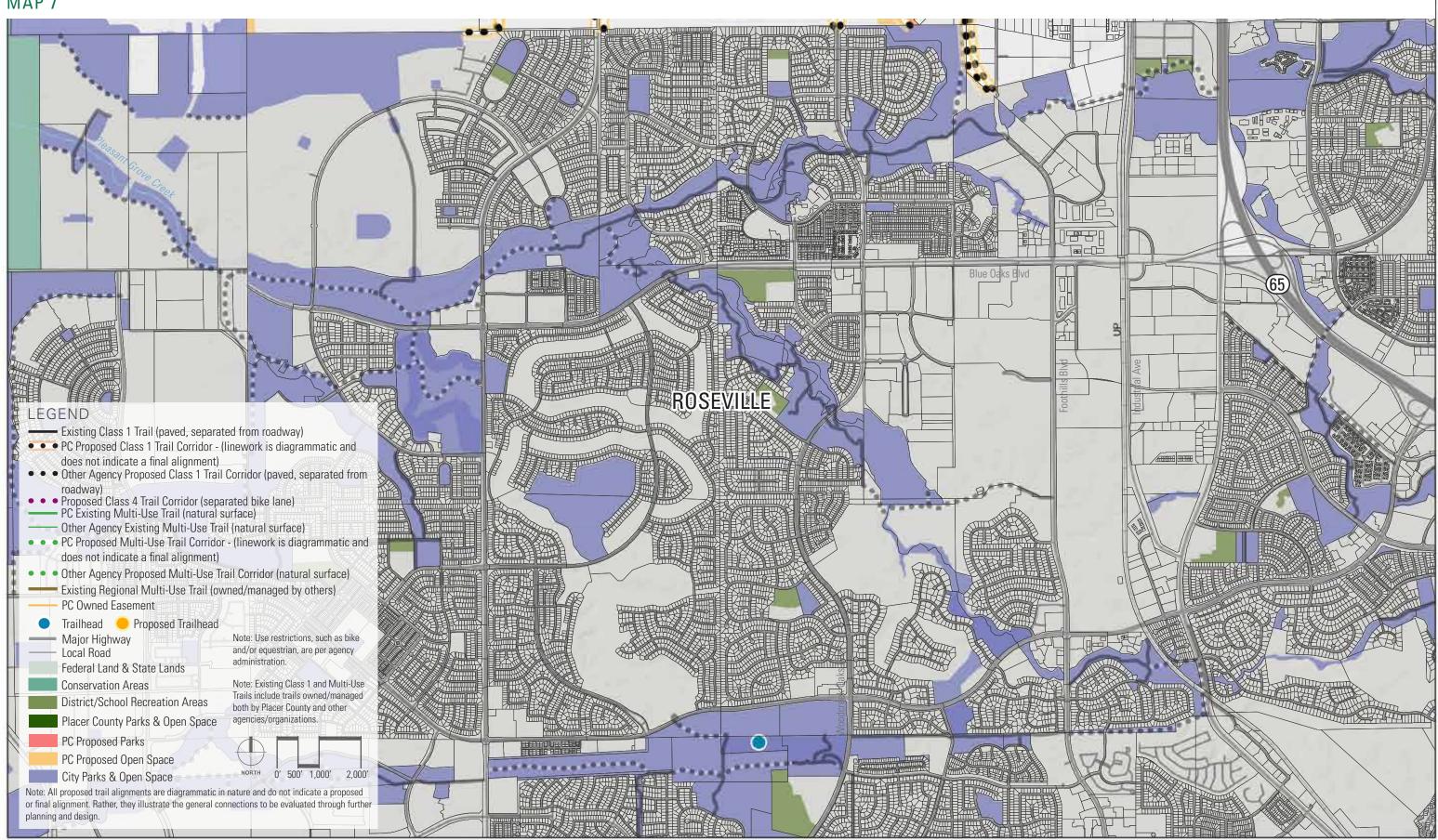


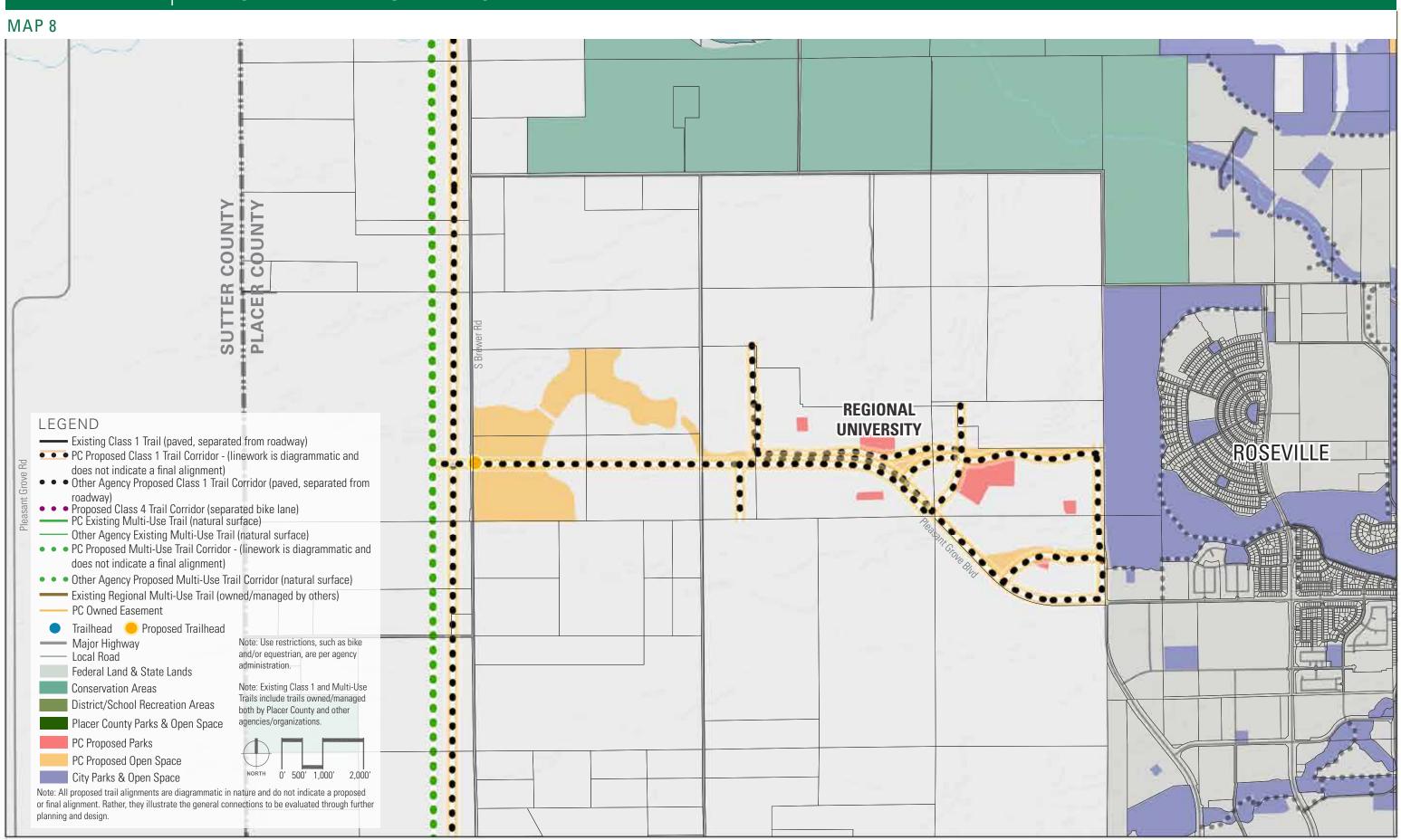
FOLSOM LAKE	ATE
 LEGEND Existing Class 1 Trail (paved, separate PC Proposed Class 1 Trail Corridor - (li does not indicate a final alignment) Other Agency Proposed Class 1 Trail (roadway) Proposed Class 4 Trail Corridor (separ PC Existing Multi-Use Trail (natural su Other Agency Existing Multi-Use Trail Corridor does not indicate a final alignment) Other Agency Proposed Multi-Use Trail Corridor does not indicate a final alignment) Other Agency Proposed Multi-Use Trail Existing Regional Multi-Use Trail (own PC Owned Easement) 	ed from roadway) inework is diagrammatic and Corridor (paved, separated from rated bike lane) urface) I (natural surface) - (linework is diagrammatic and iil Corridor (natural surface)
 Trailhead Proposed Trailhead Major Highway Local Road Federal Land & State Lands Conservation Areas District/School Recreation Areas Placer County Parks & Open Space PC Proposed Open Space City Parks & Open Space 	Note: Use restrictions, such as bike and/or equestrian, are per agency administration. Note: Existing Class 1 and Multi-Use trails include trails owned/managed both by Placer County and other agencies/organizations.

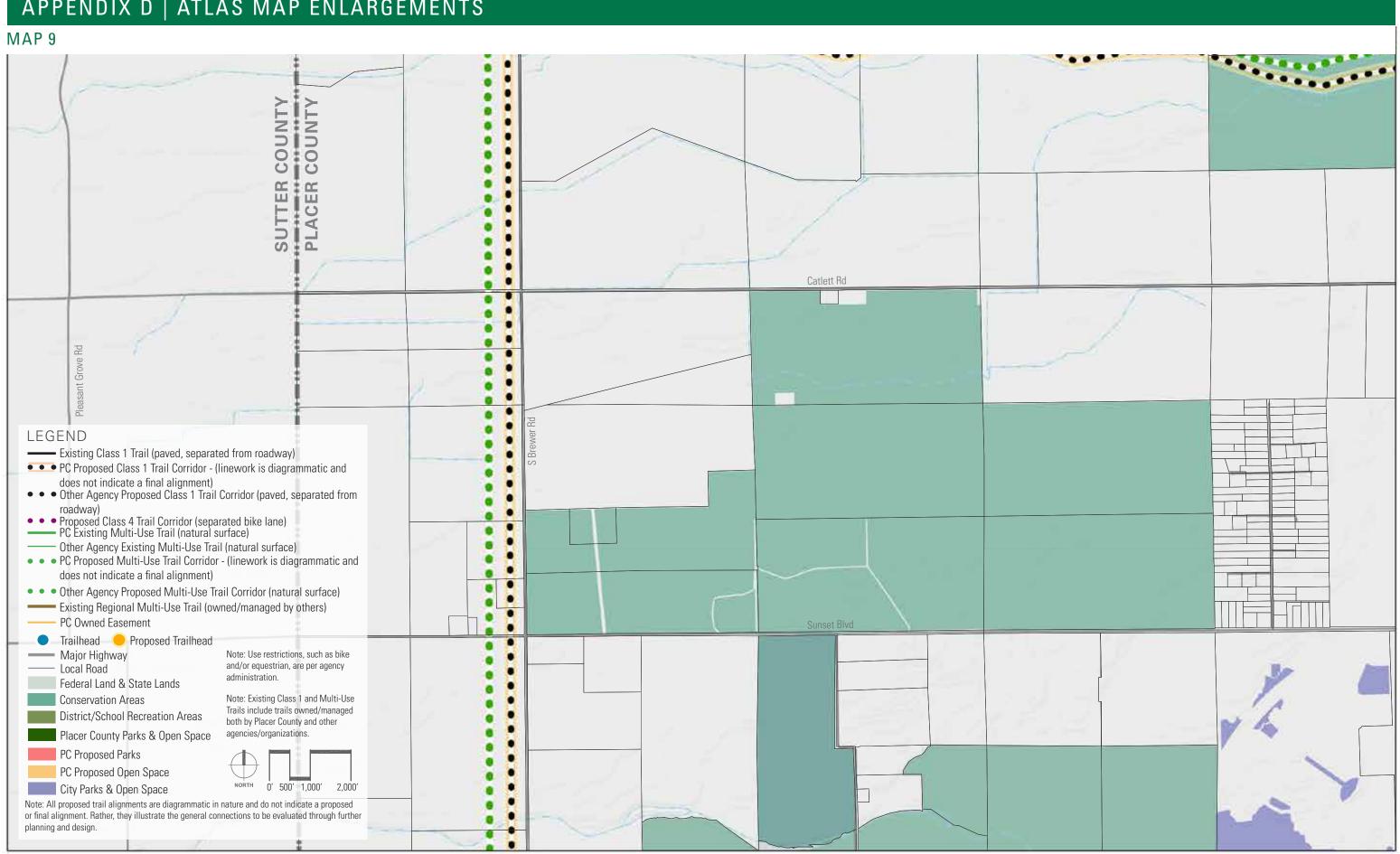
Note: All proposed trail alignments are diagrammatic in nature and do not indicate a proposed or final alignment. Rather, they illustrate the general connections to be evaluated through further planning and design.

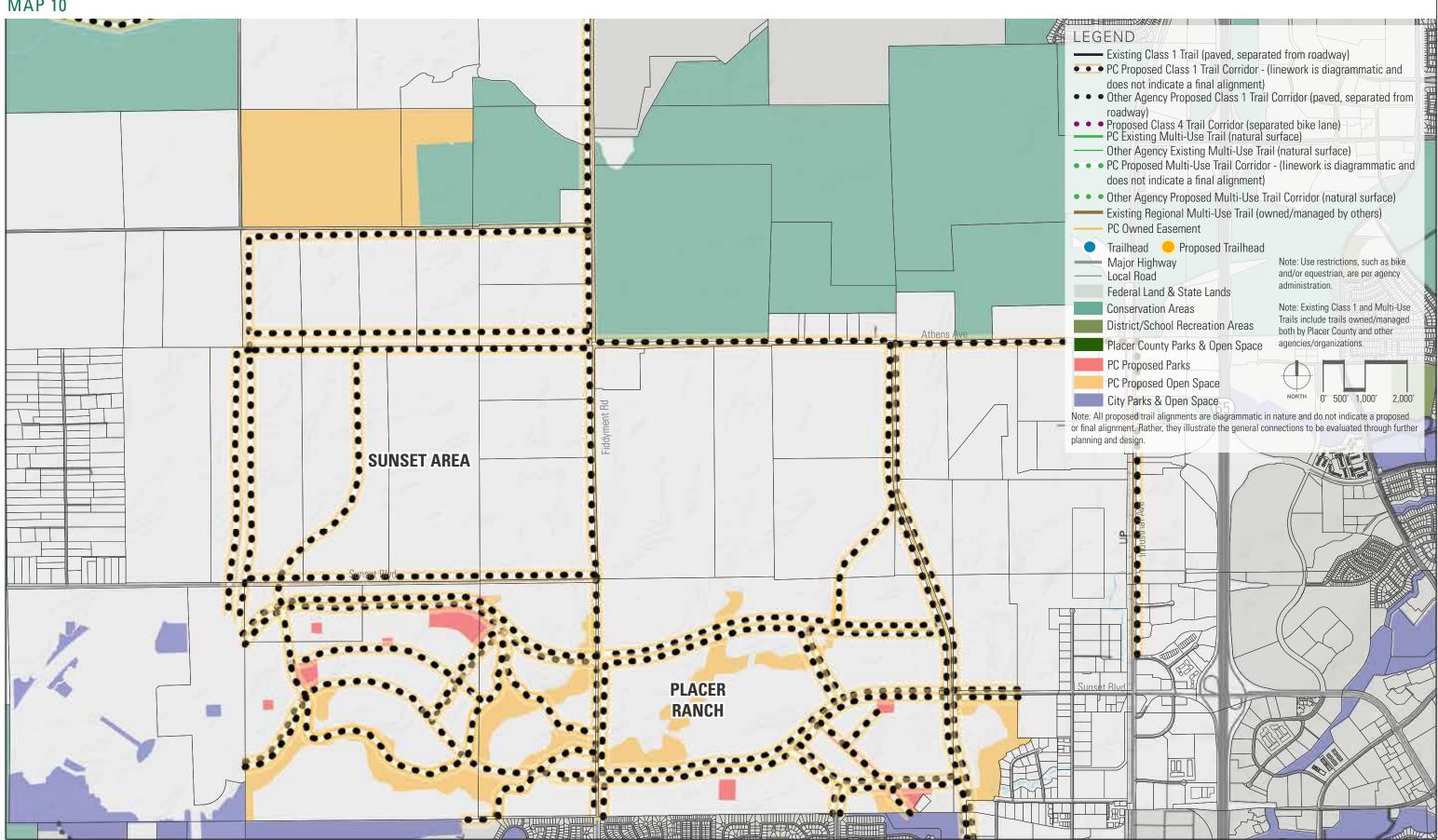


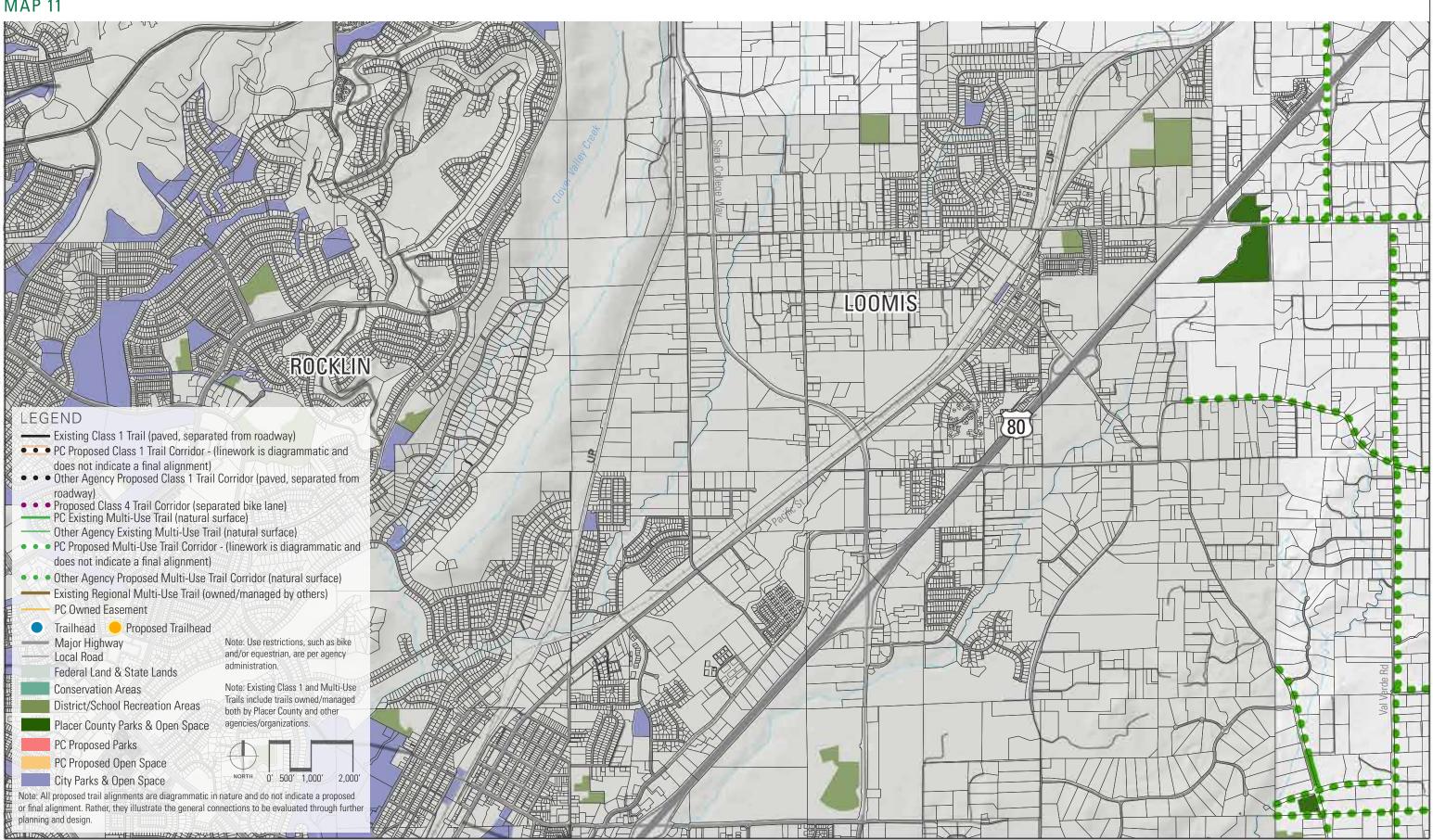




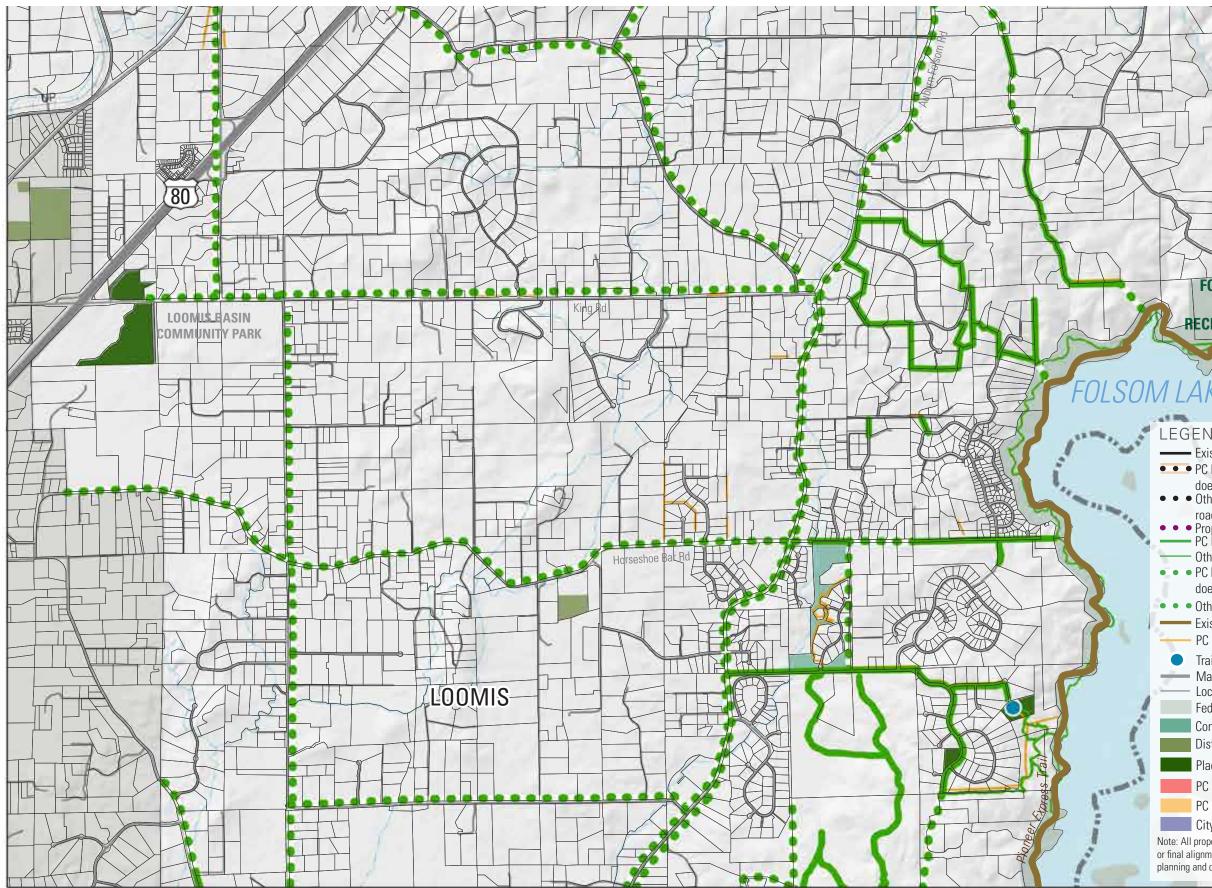








MAP 12



FOLSOM LAKE STATE

RECREATION AREA

L	F	G	E	Ν	D

- Existing Class 1 Trail (paved, separated from roadway)
- •••• PC Proposed Class 1 Trail Corridor (linework is diagrammatic and does not indicate a final alignment)
 Other Agency Proposed Class 1 Trail Corridor (paved, separated from

CERCOUNTRY ORADO COUNTRY

Ц

- roadway)
- Proposed Class 4 Trail Corridor (separated bike lane)
 PC Existing Multi-Use Trail (natural surface)

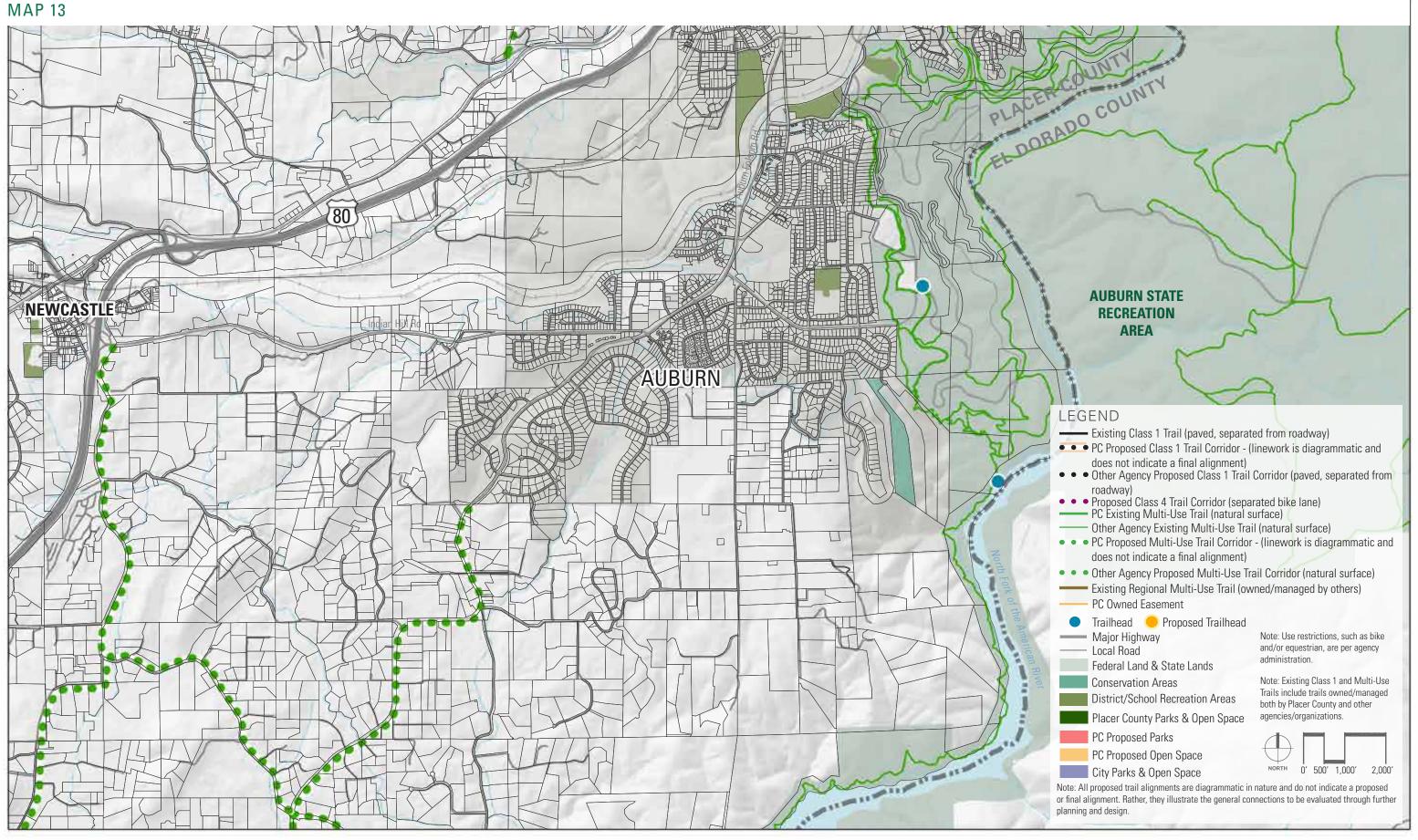
- Other Agency Existing Multi-Use Trail (natural surface)
 PC Proposed Multi-Use Trail Corridor (linework is diagrammatic and does not indicate a final alignment)
- • Other Agency Proposed Multi-Use Trail Corridor (natural surface) Existing Regional Multi-Use Trail (owned/managed by others) PC Owned Easement
- Trailhead – Proposed Trailhead — Major Highway Local Road Federal Land & State Lands Conservation Areas District/School Recreation Areas
- Placer County Parks & Open Space
- PC Proposed Parks
 - PC Proposed Open Space
- City Parks & Open Space

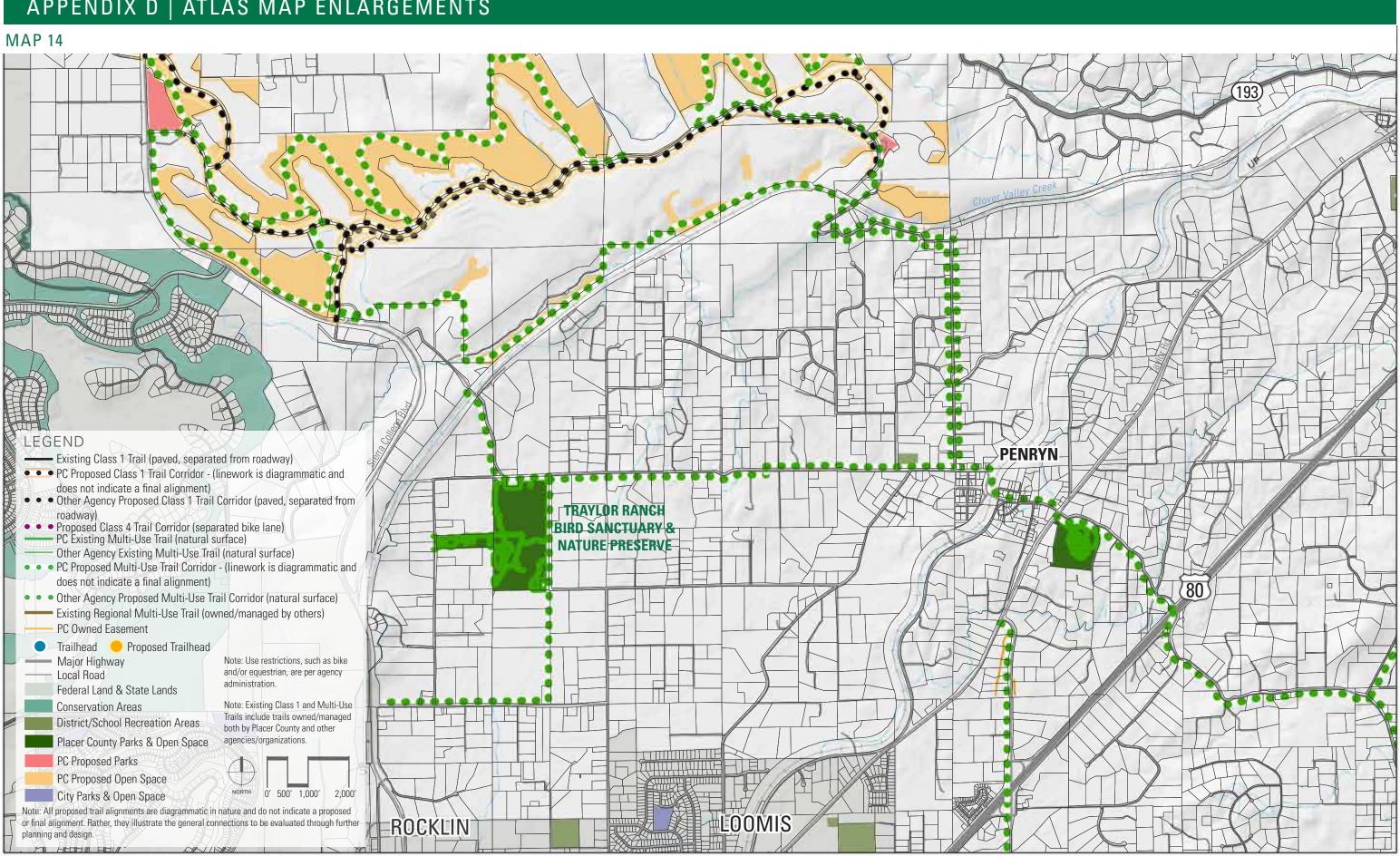
Note: Use restrictions, such as bike and/or equestrian, are per agency administration.

Note: Existing Class 1 and Multi-Use Trails include trails owned/managed both by Placer County and other agencies/organizations.



Note: All proposed trail alignments are diagrammatic in nature and do not indicate a proposed or final alignment. Rather, they illustrate the general connections to be evaluated through further planning and design.

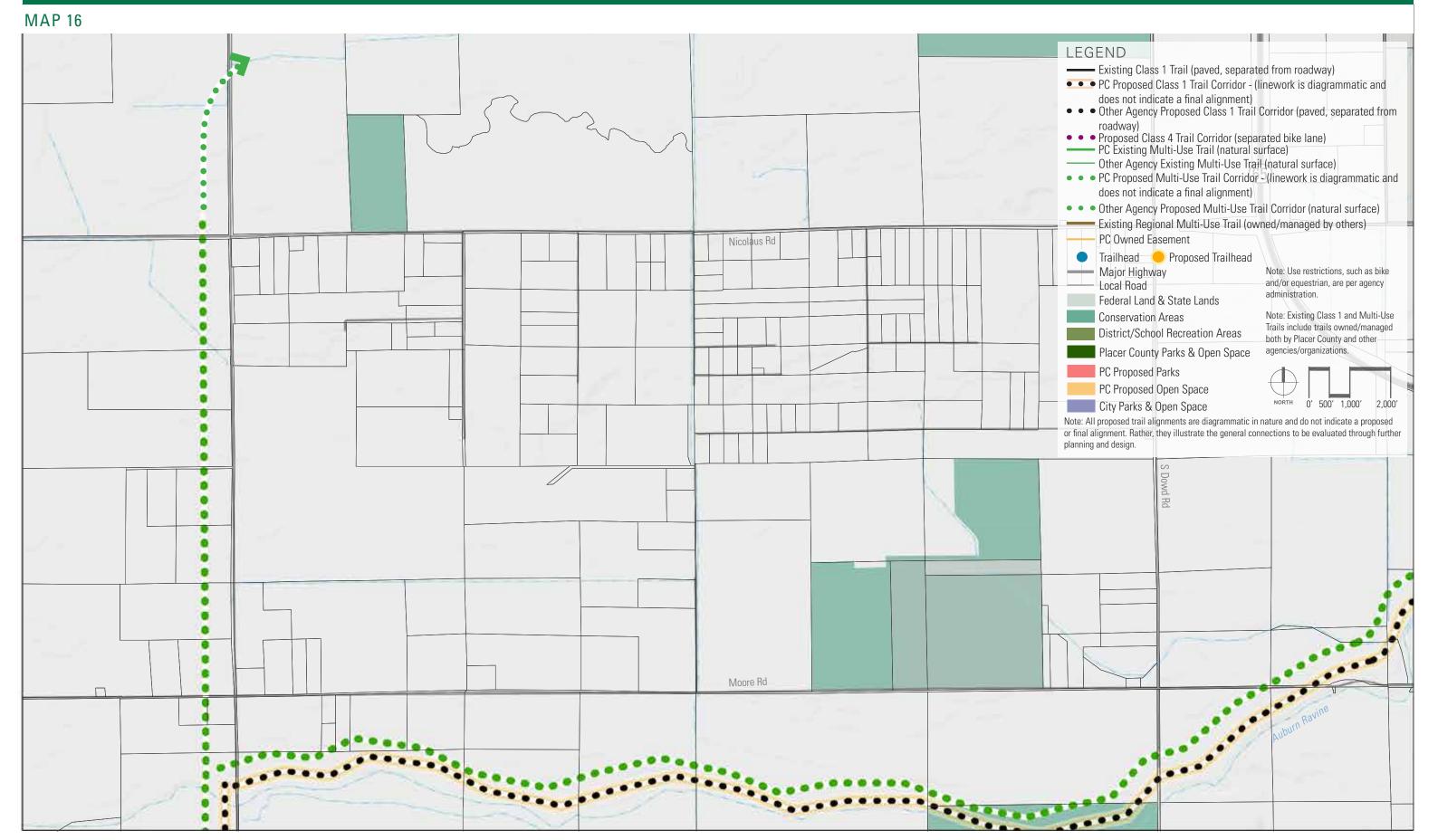


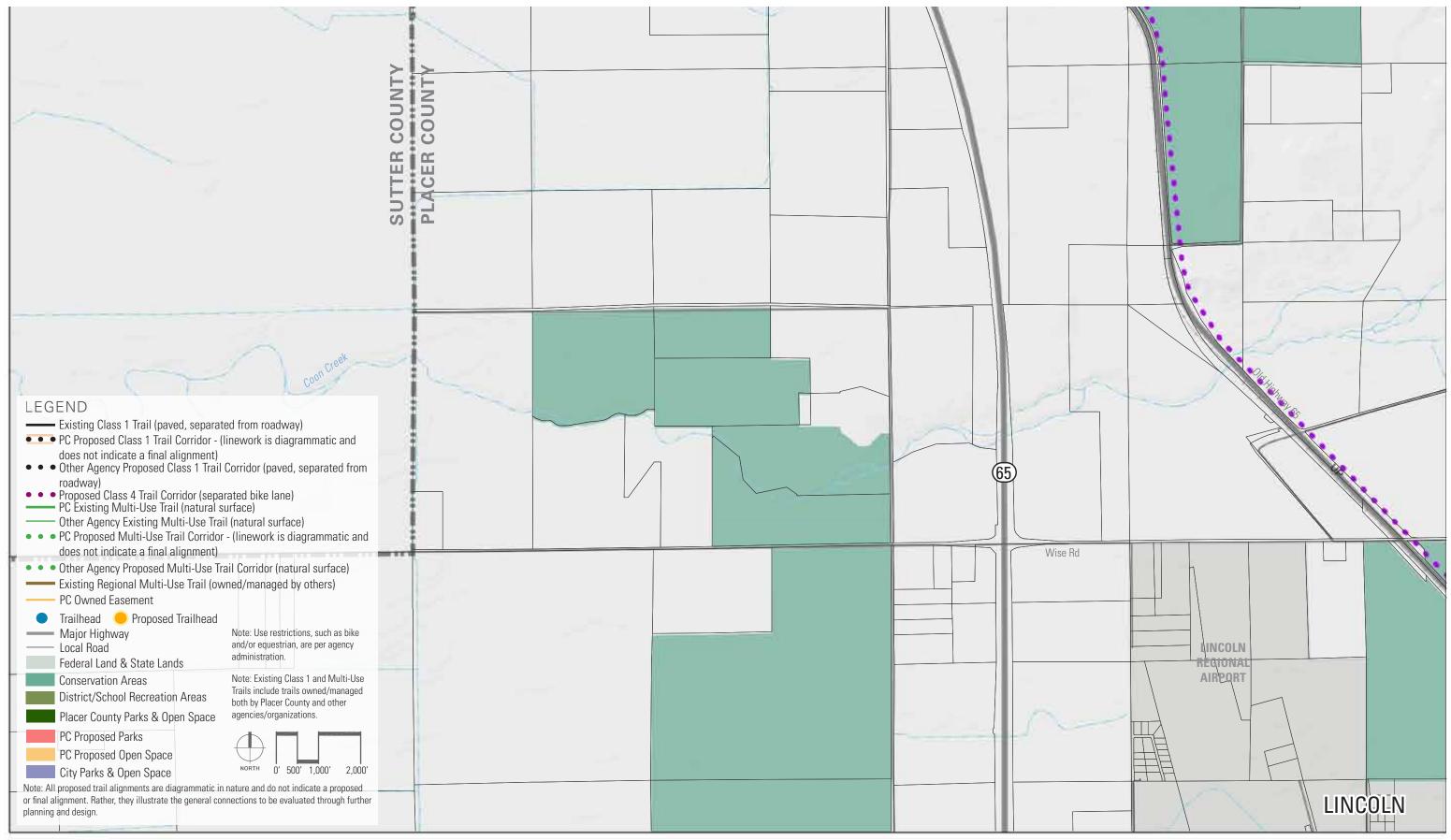


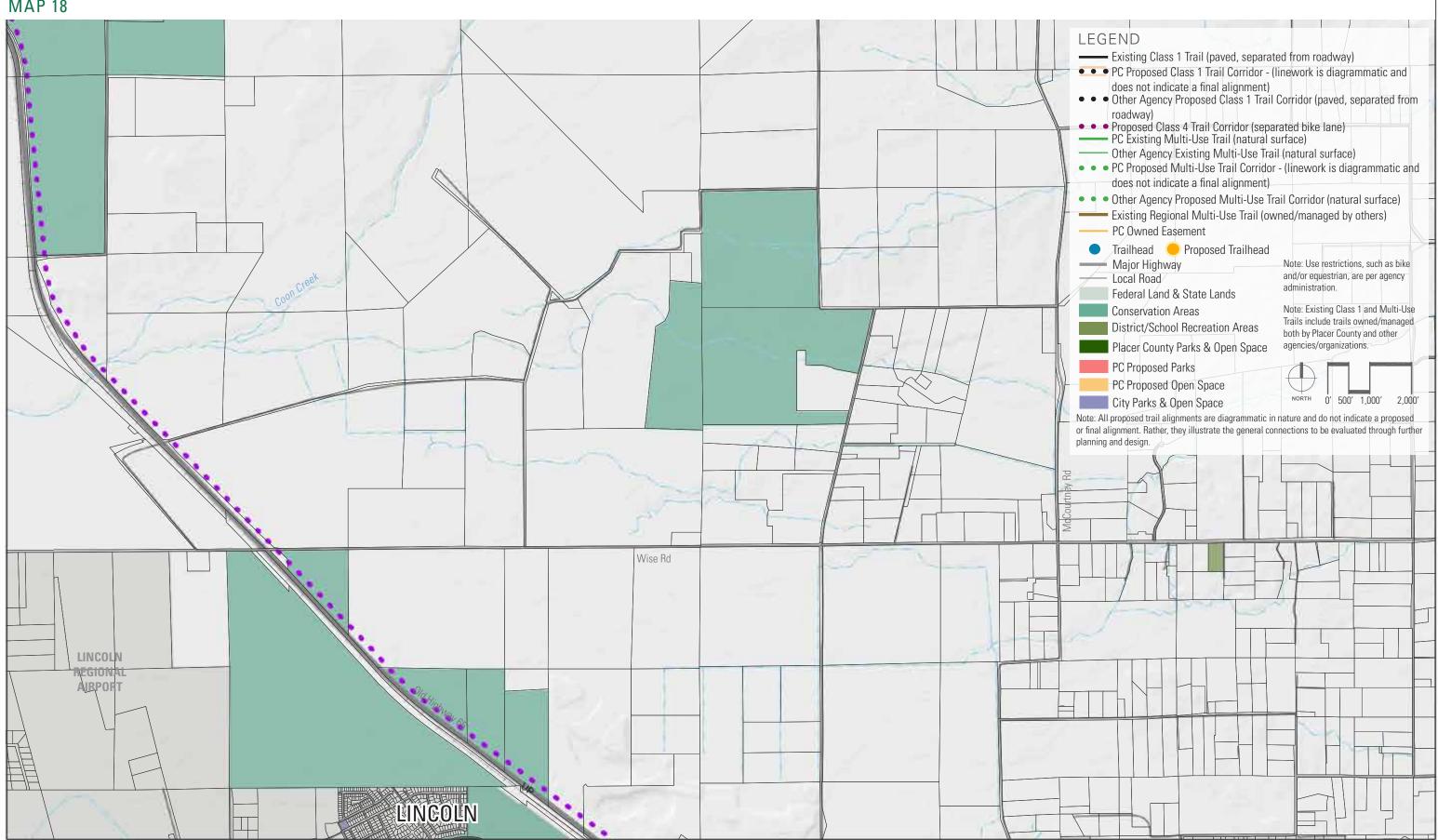
PARKS AND TRAILS MASTER PLAN: APPENDIX D 17

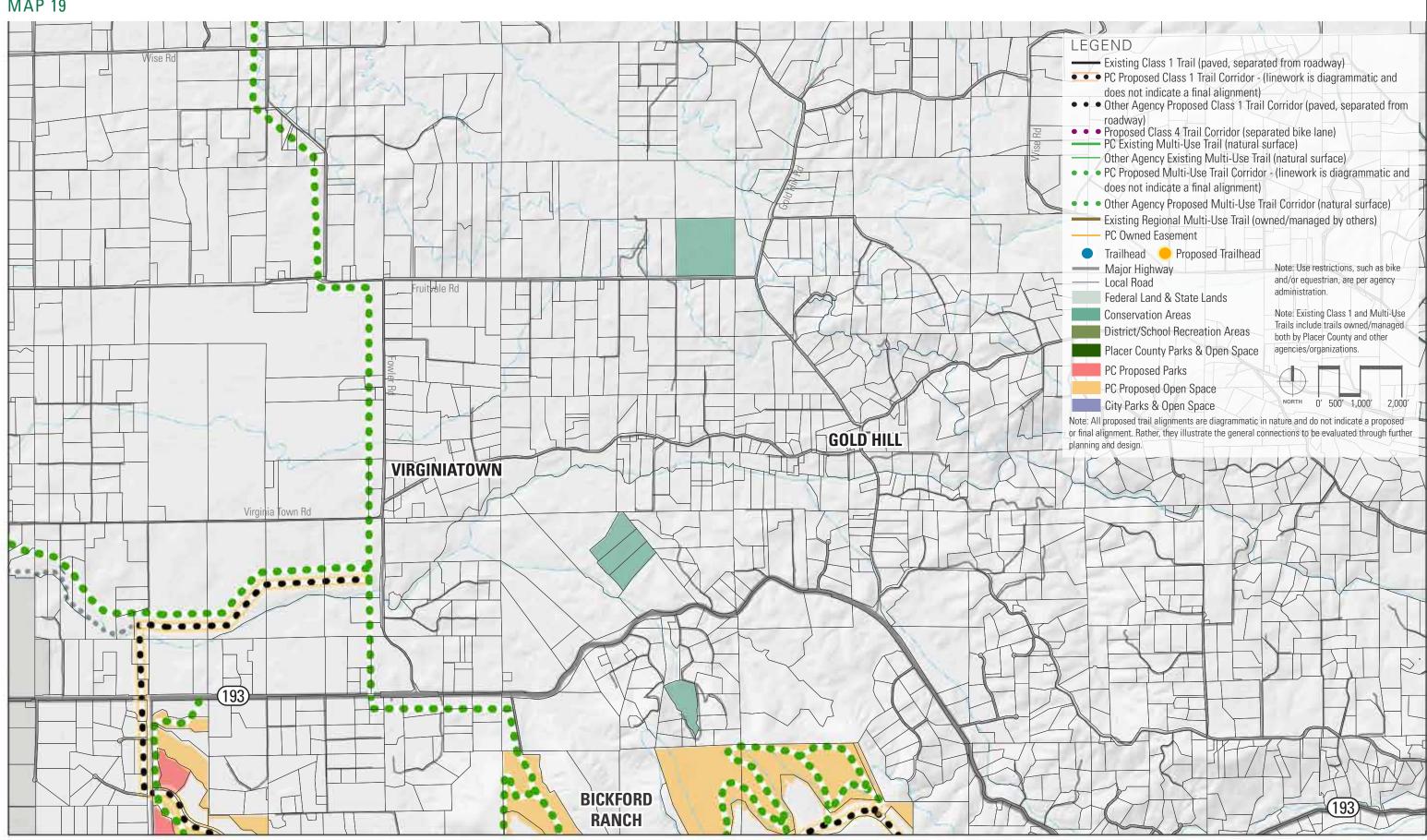


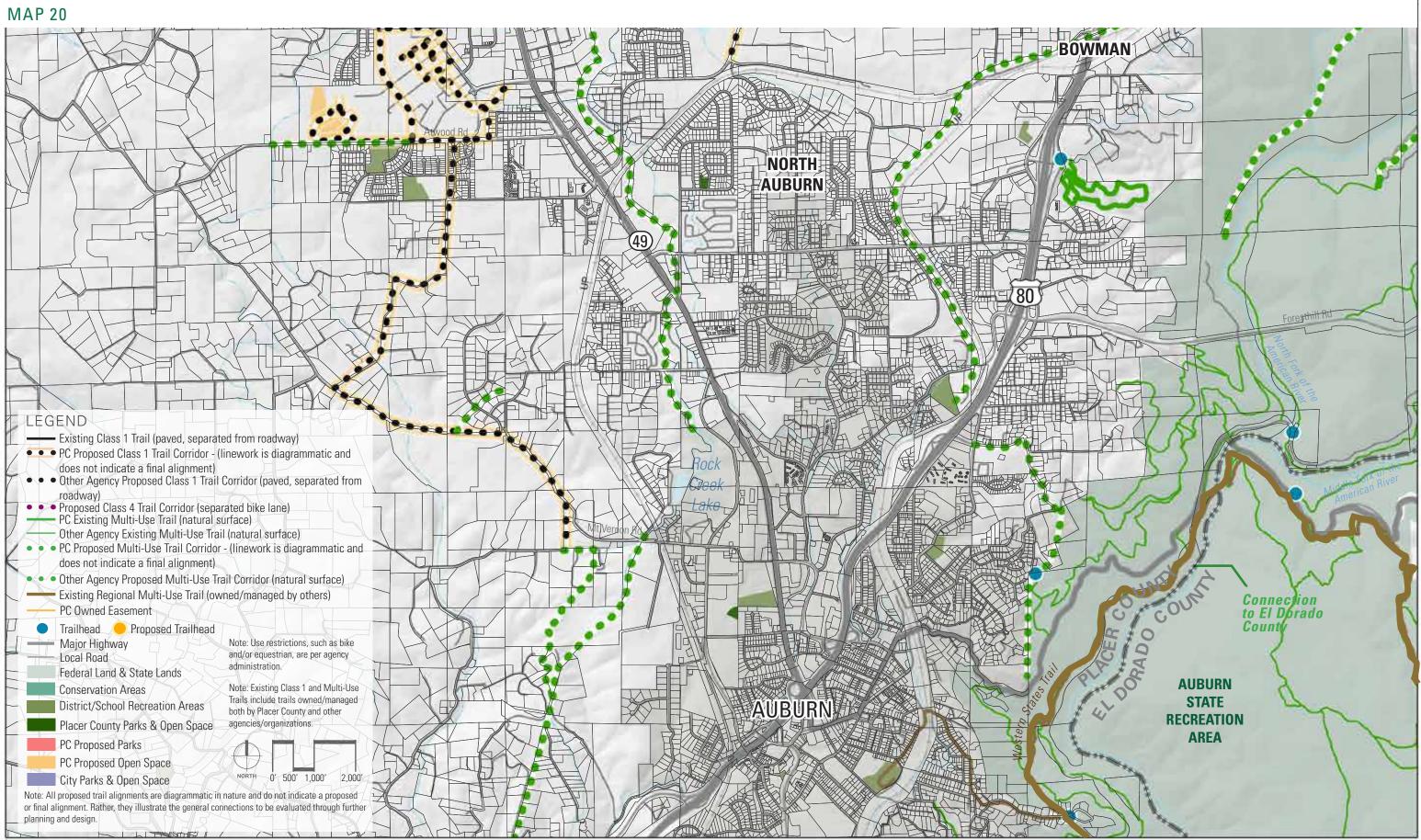
A A A A A A A A A A A A A A A A A A A			
		3	
EGEND Existing Class 1 Trail (PC Proposed Class 1 Trail does not indicate a fir Other Agency Propose roadway) Proposed Class 4 Trail PC Existing Multi-Use Other Agency Existing PC Proposed Multi-Us does not indicate a fir Other Agency Propose Existing Regional Mul PC Owned Easement	Trail Corridor - (nal alignment) ed Class 1 Trail I Corridor (sepa Trail (natural s Multi-Use Tra e Trail Corridor nal alignment) ed Multi-Use Tr iti-Use Trail (ow	linework is diagram Corridor (paved, so parted bike lane) surface) il (natural surface) r - (linework is diag rail Corridor (natura	eparated from rammatic and Il surface)
Major Highway Local Road Federal Land & State	sed Trailhead Lands	Note: Use restriction and/or equestrian, a administration.	re per agency
Conservation Areas District/School Recrea Placer County Parks &		Note: Existing Class Trails include trails of both by Placer Count agencies/organizatio	wned/managed y and other
PC Proposed Parks PC Proposed Open Sp City Parks & Open Sp lote: All proposed trail alignments a r final alignment. Rather, they illustr lanning and design.	ace re diagrammatic ir	n nature and do not indi	



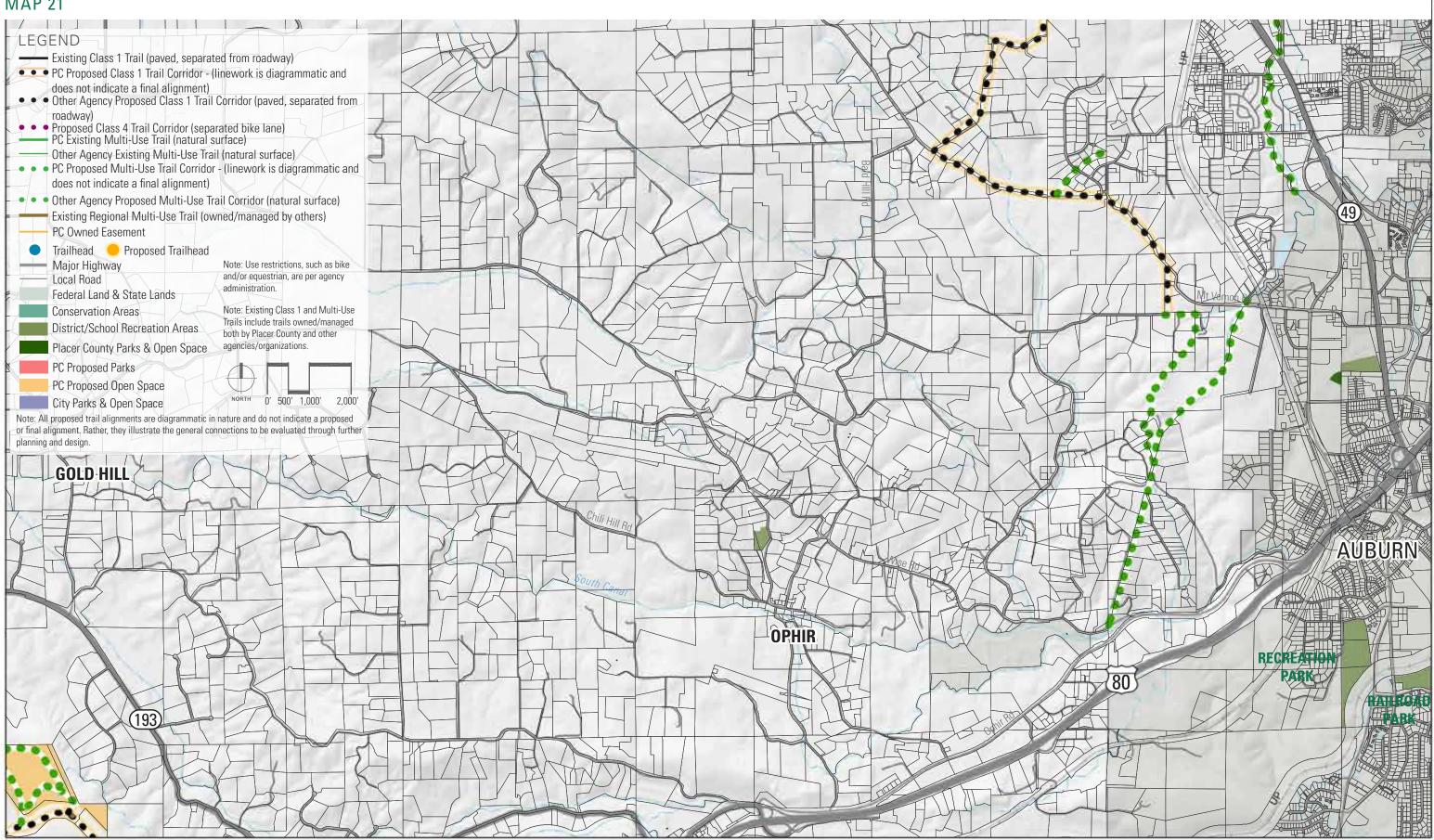


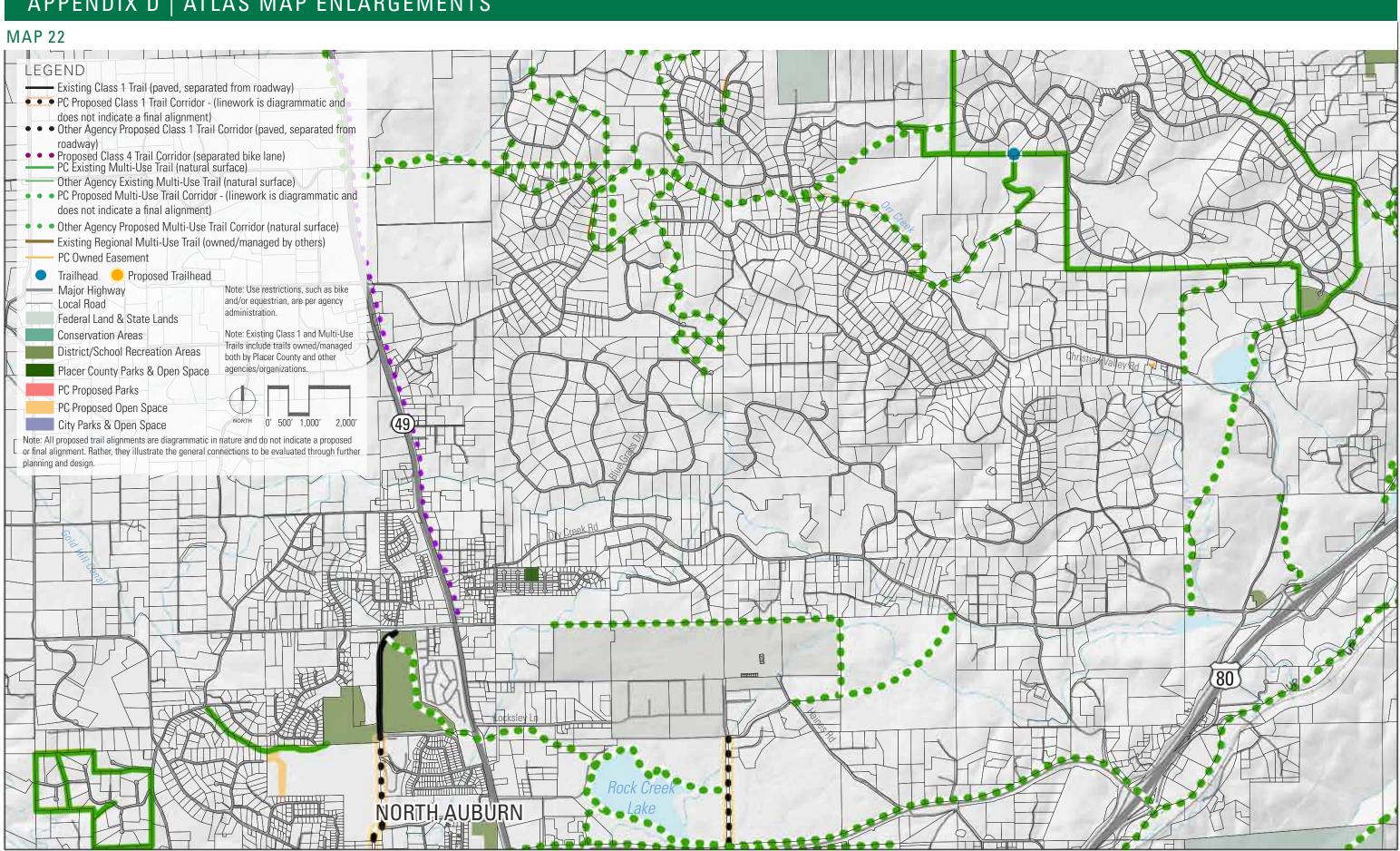




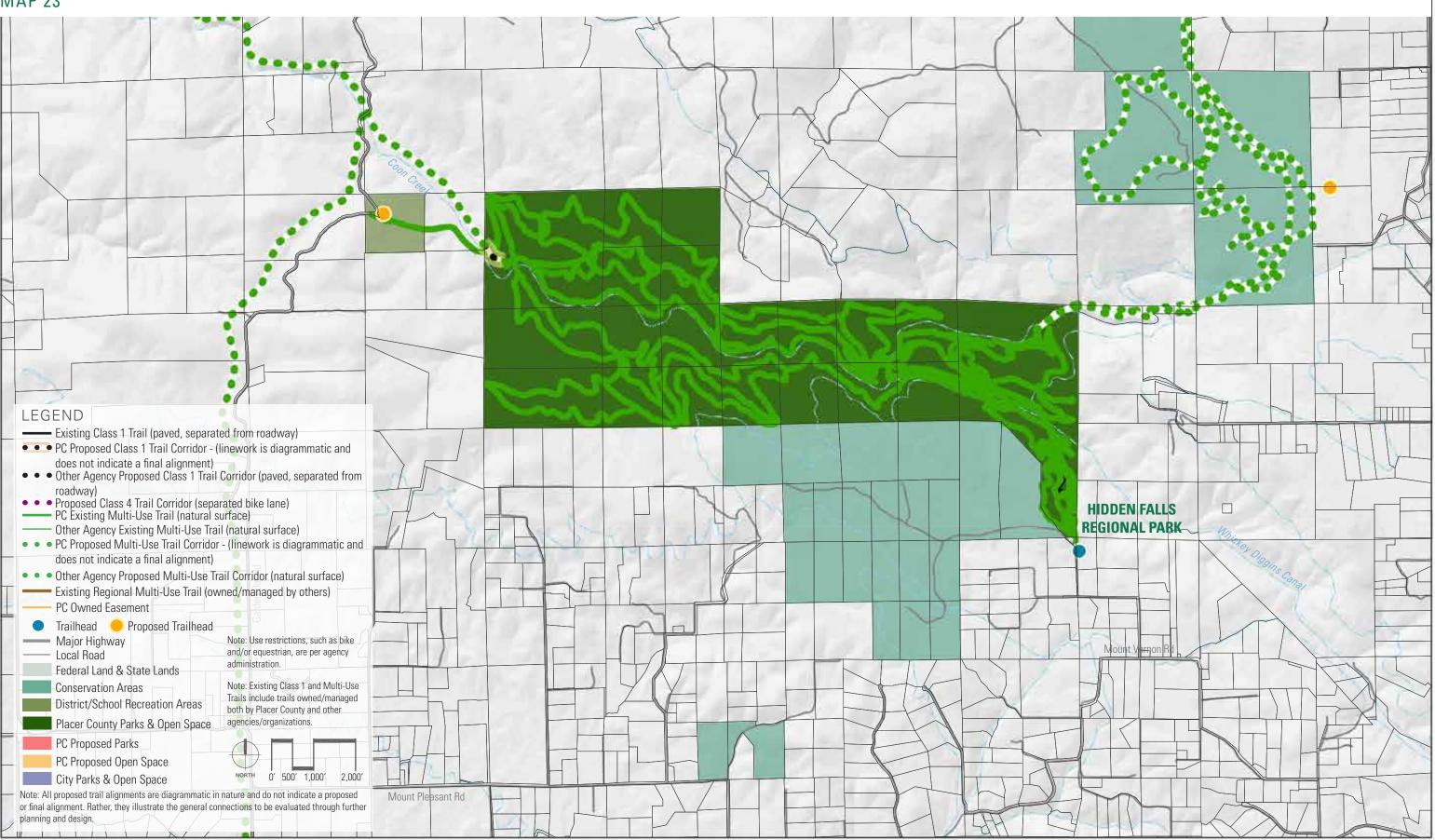


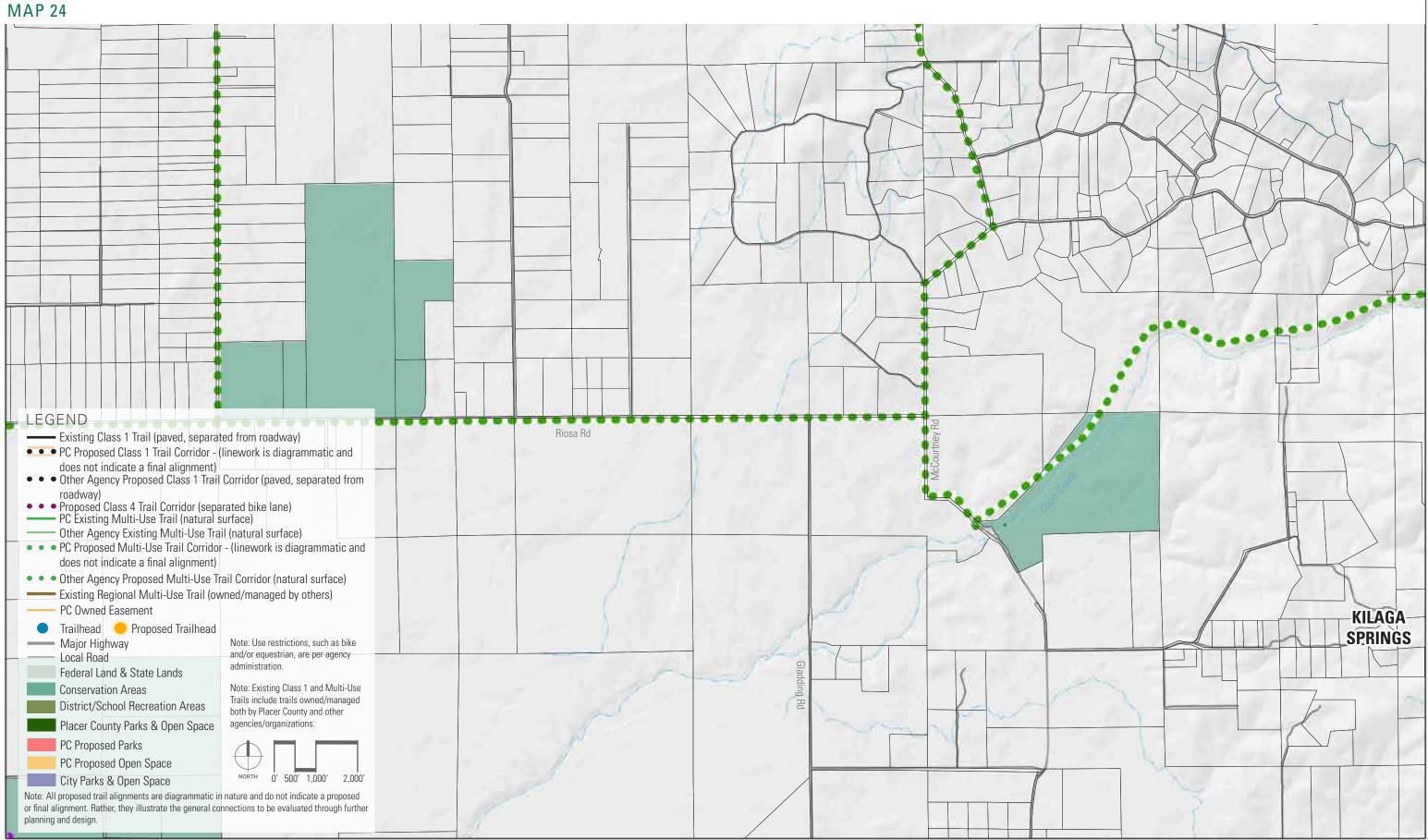
PARKS AND TRAILS MASTER PLAN: APPENDIX D 23





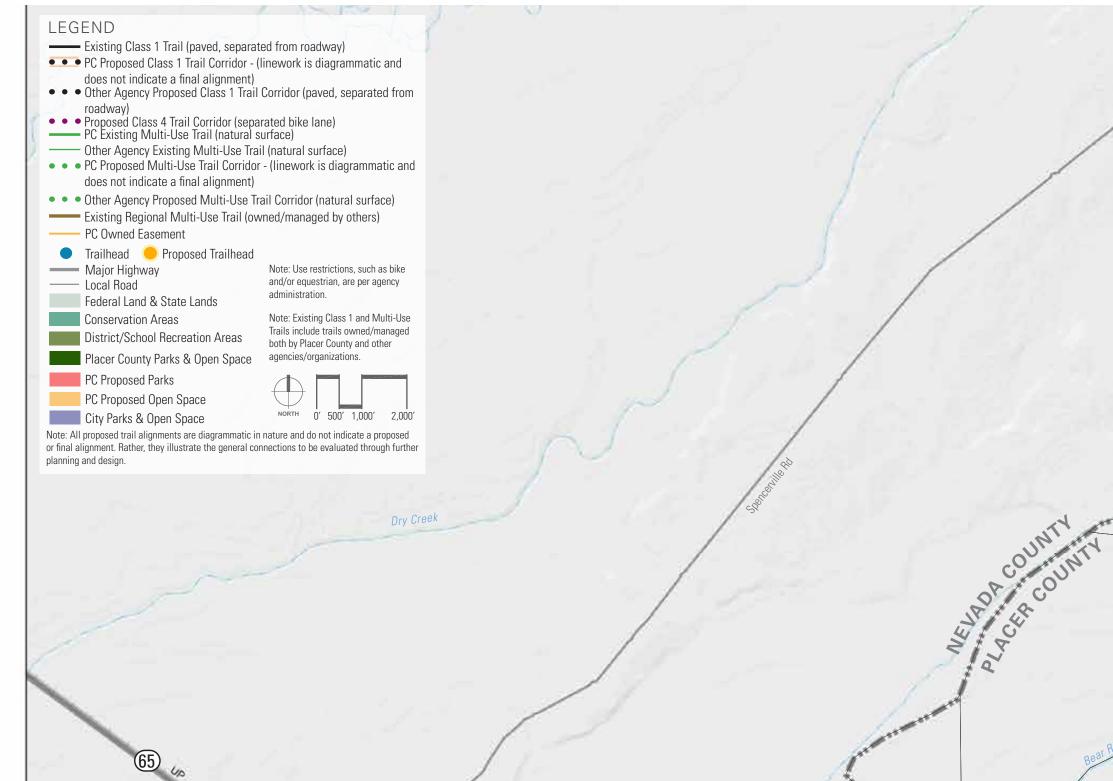
PARKS AND TRAILS MASTER PLAN: APPENDIX D 25

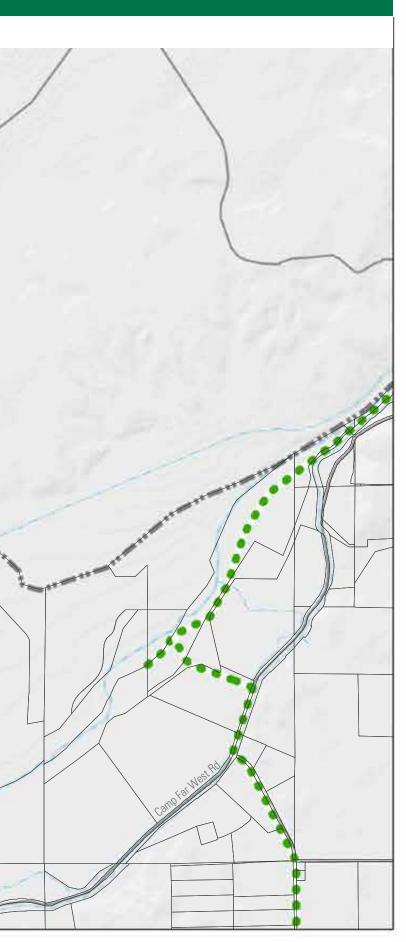




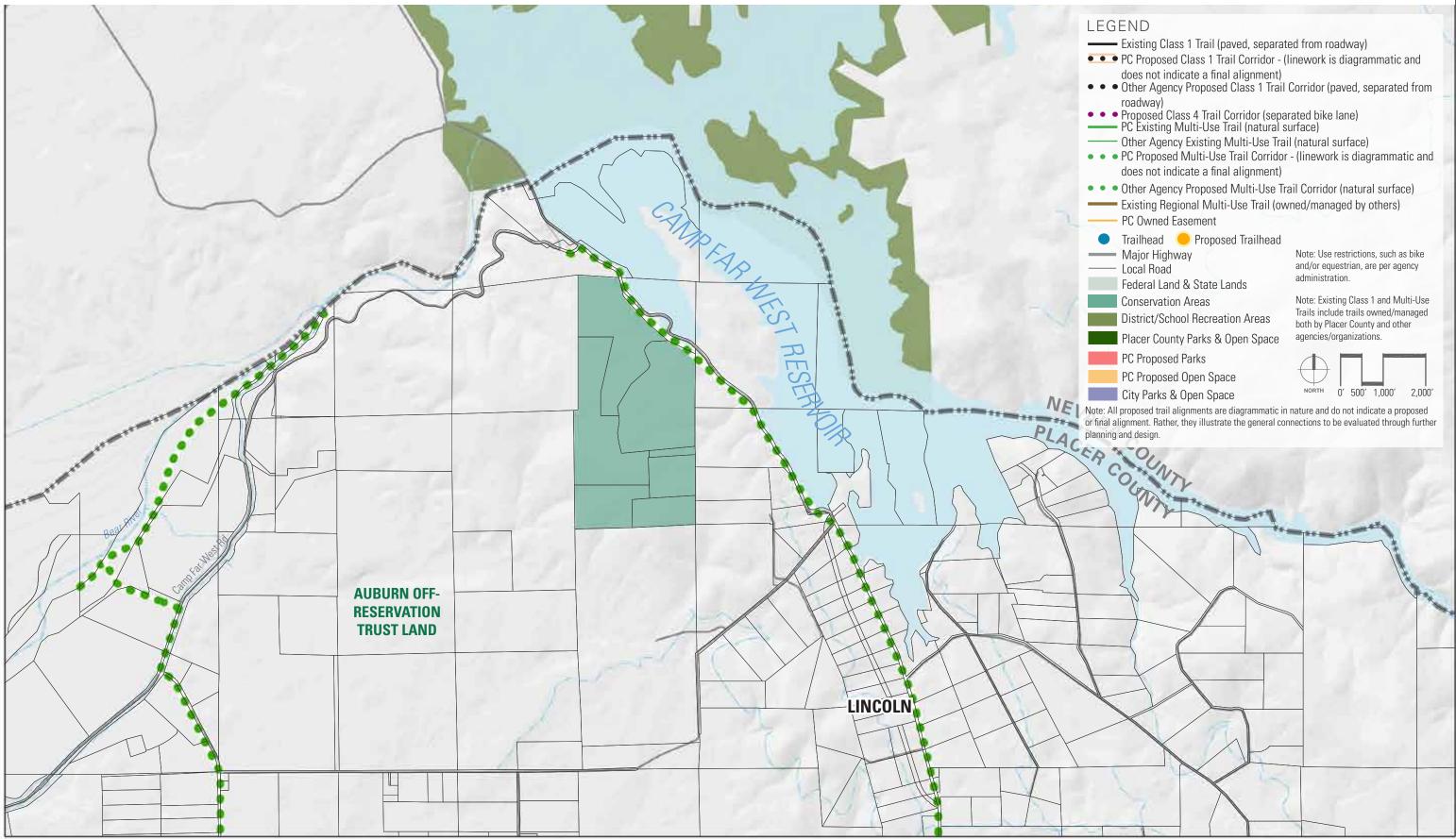
PARKS AND TRAILS MASTER PLAN: APPENDIX D 27

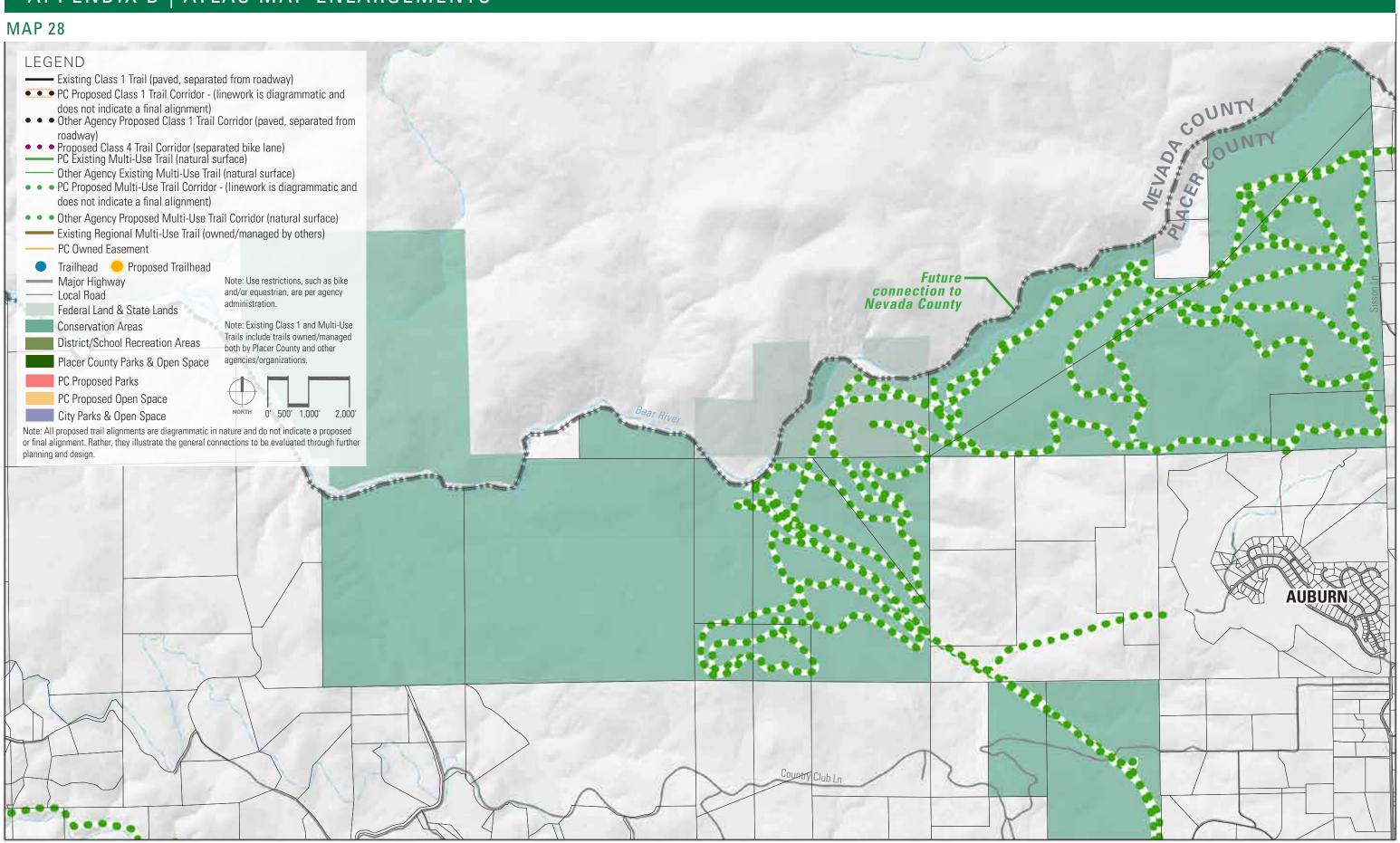




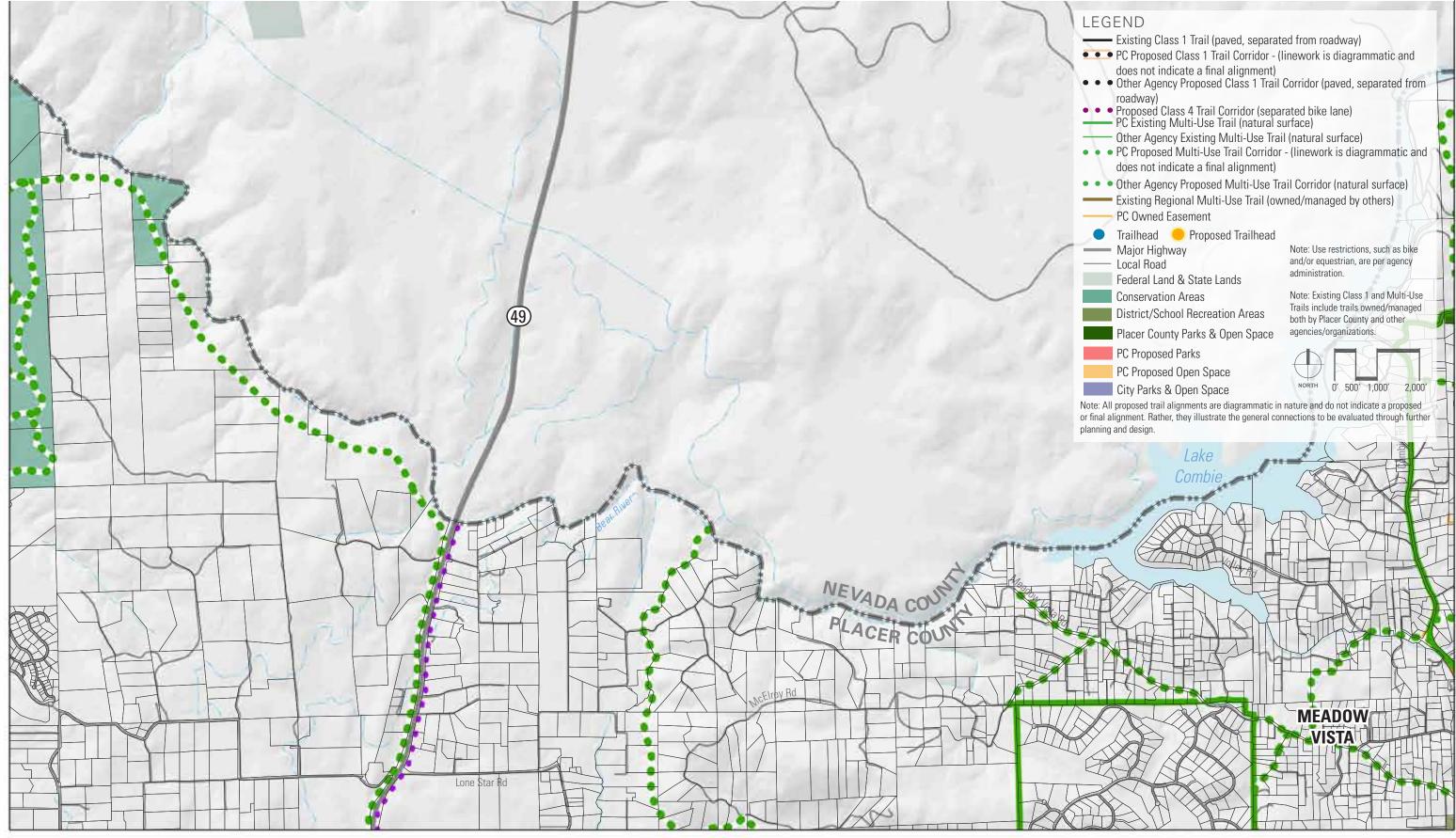


PARKS AND TRAILS MASTER PLAN: APPENDIX D 29



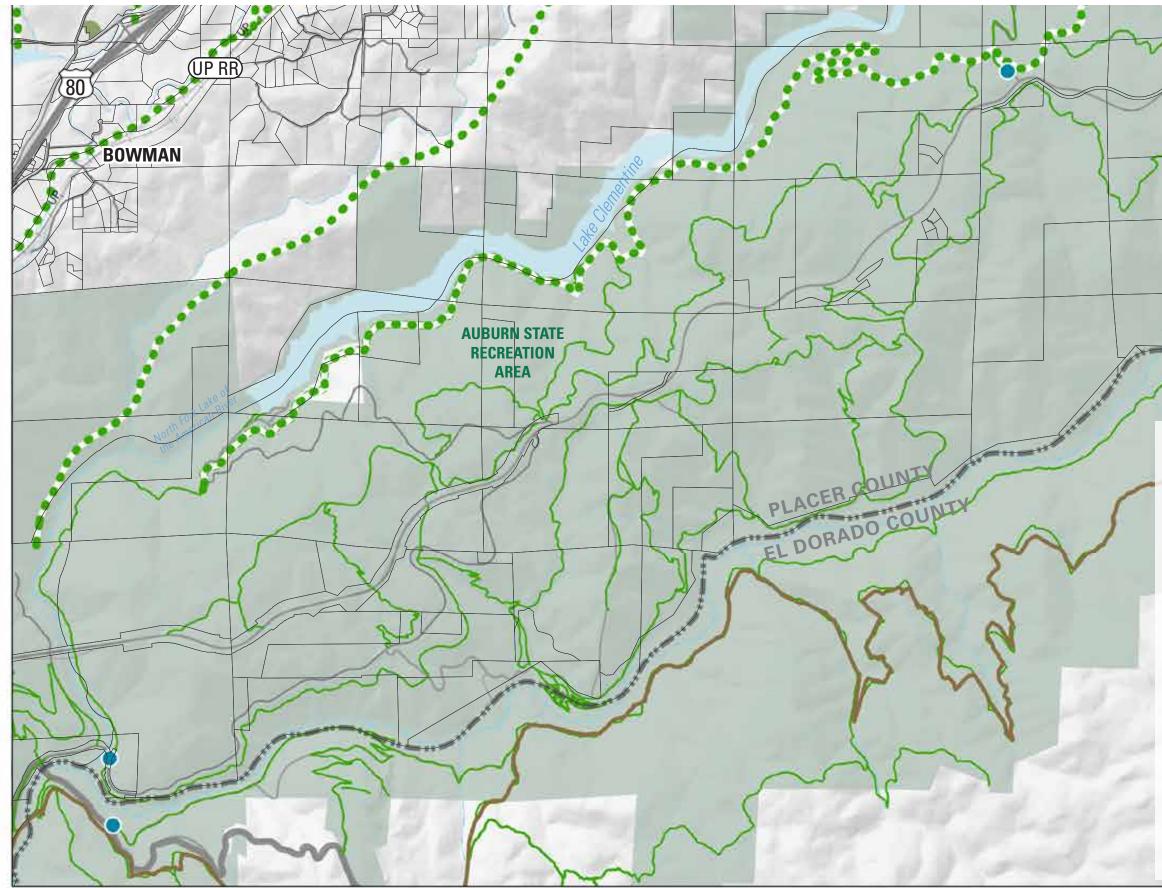


MAP 29



32 COUNTY OF PLACER

MAP 30



and the same a statement of

LEGEND

- Existing Class 1 Trail (paved, separated from roadway)
- ••• PC Proposed Class 1 Trail Corridor (linework is diagrammatic and does not indicate a final alignment)
 Other Agency Proposed Class 1 Trail Corridor (paved, separated from
- roadway)
- Proposed Class 4 Trail Corridor (separated bike lane)
 PC Existing Multi-Use Trail (natural surface)
- Other Agency Existing Multi-Use Trail (natural surface)
 PC Proposed Multi-Use Trail Corridor (linework is diagrammatic and does not indicate a final alignment)
- • Other Agency Proposed Multi-Use Trail Corridor (natural surface) Existing Regional Multi-Use Trail (owned/managed by others) PC Owned Easement
- Trailhead
 Proposed Trailhead Major Highway Local Road Federal Land & State Lands Conservation Areas District/School Recreation Areas
- Placer County Parks & Open Space
- PC Proposed Parks
- PC Proposed Open Space
- City Parks & Open Space

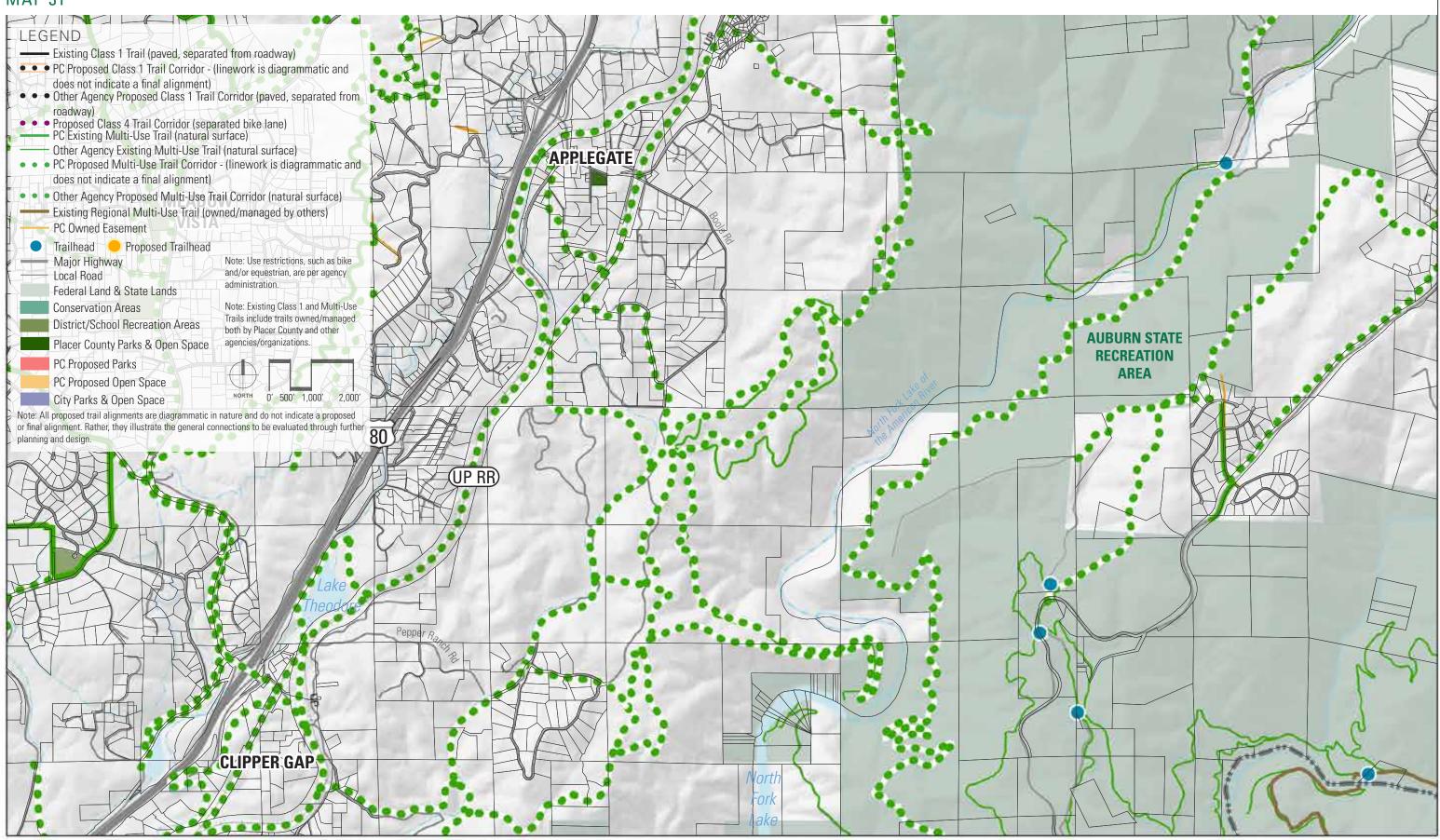
Note: Use restrictions, such as bike and/or equestrian, are per agency administration.

Note: Existing Class 1 and Multi-Use Trails include trails owned/managed both by Placer County and other agencies/organizations.

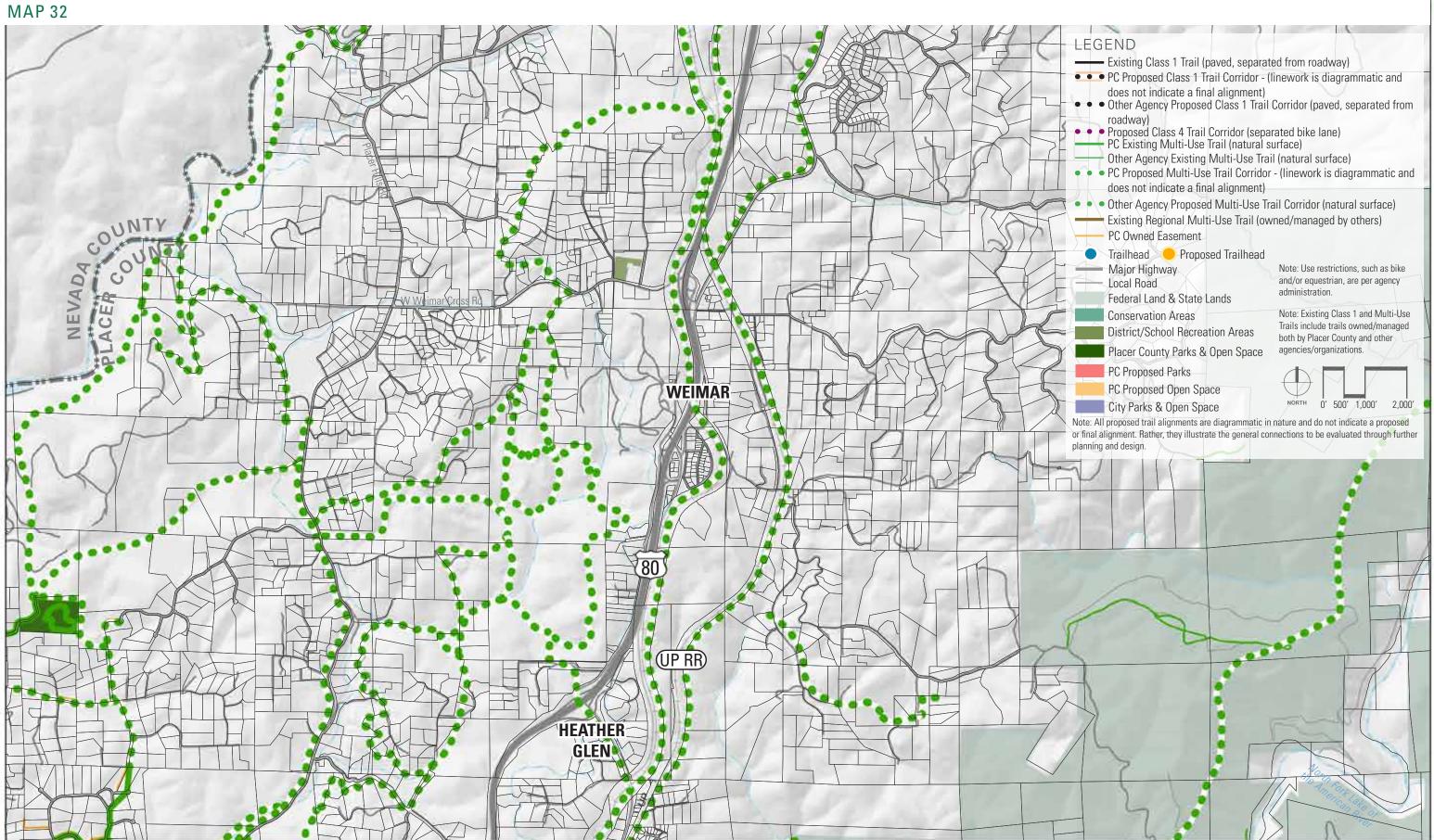


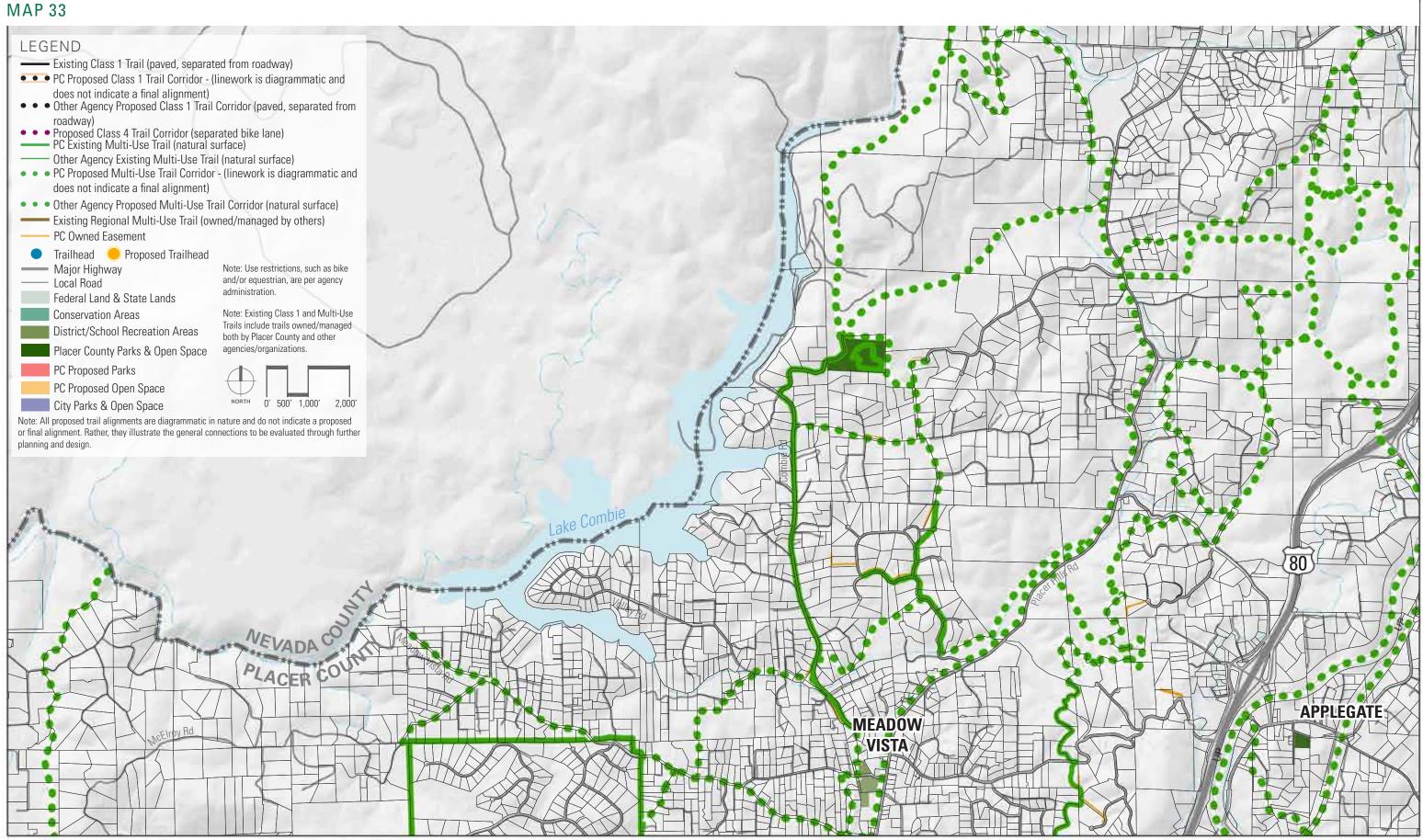
Note: All proposed trail alignments are diagrammatic in nature and do not indicate a proposed or final alignment. Rather, they illustrate the general connections to be evaluated through further planning and design.

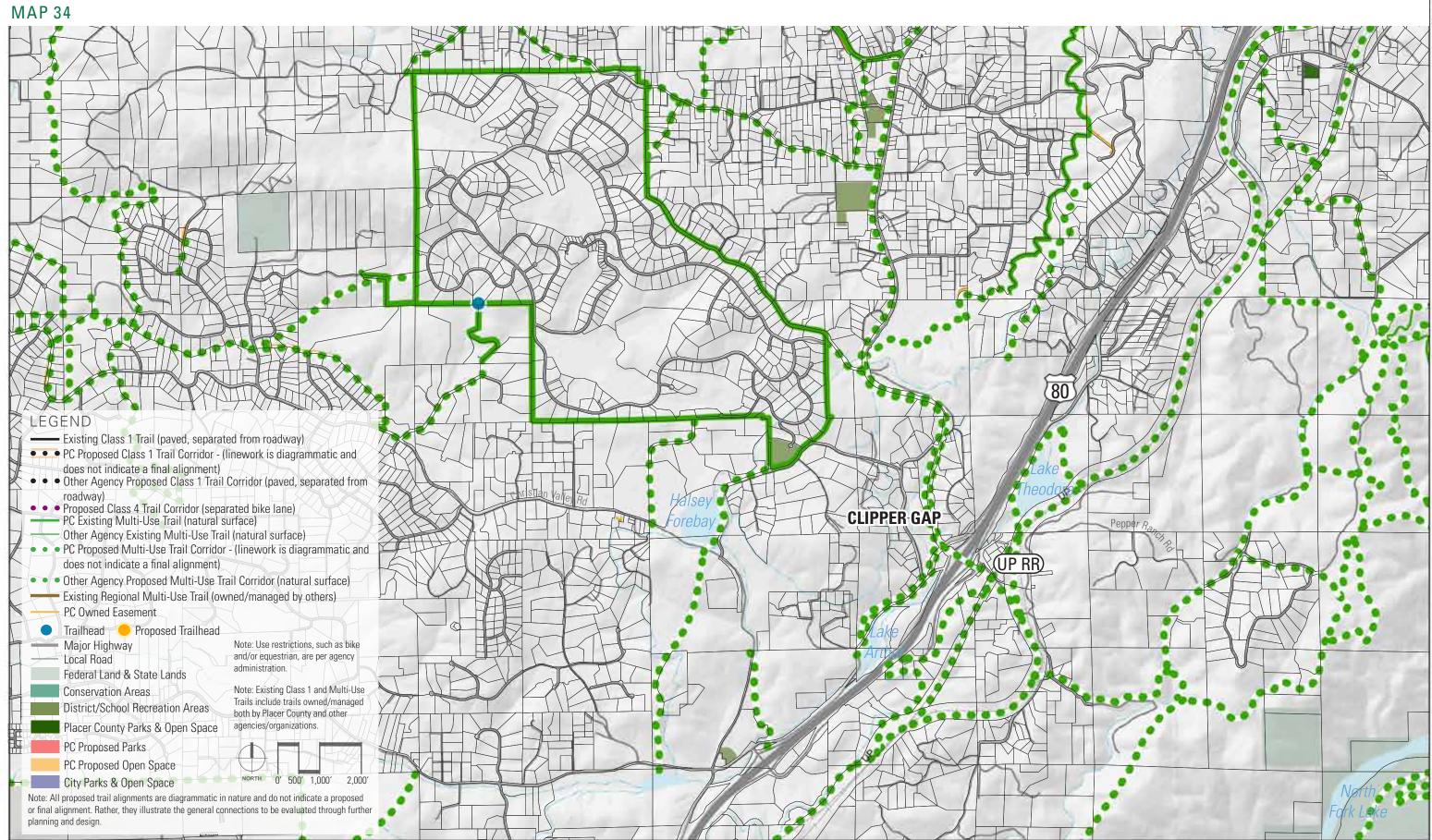
MAP 31



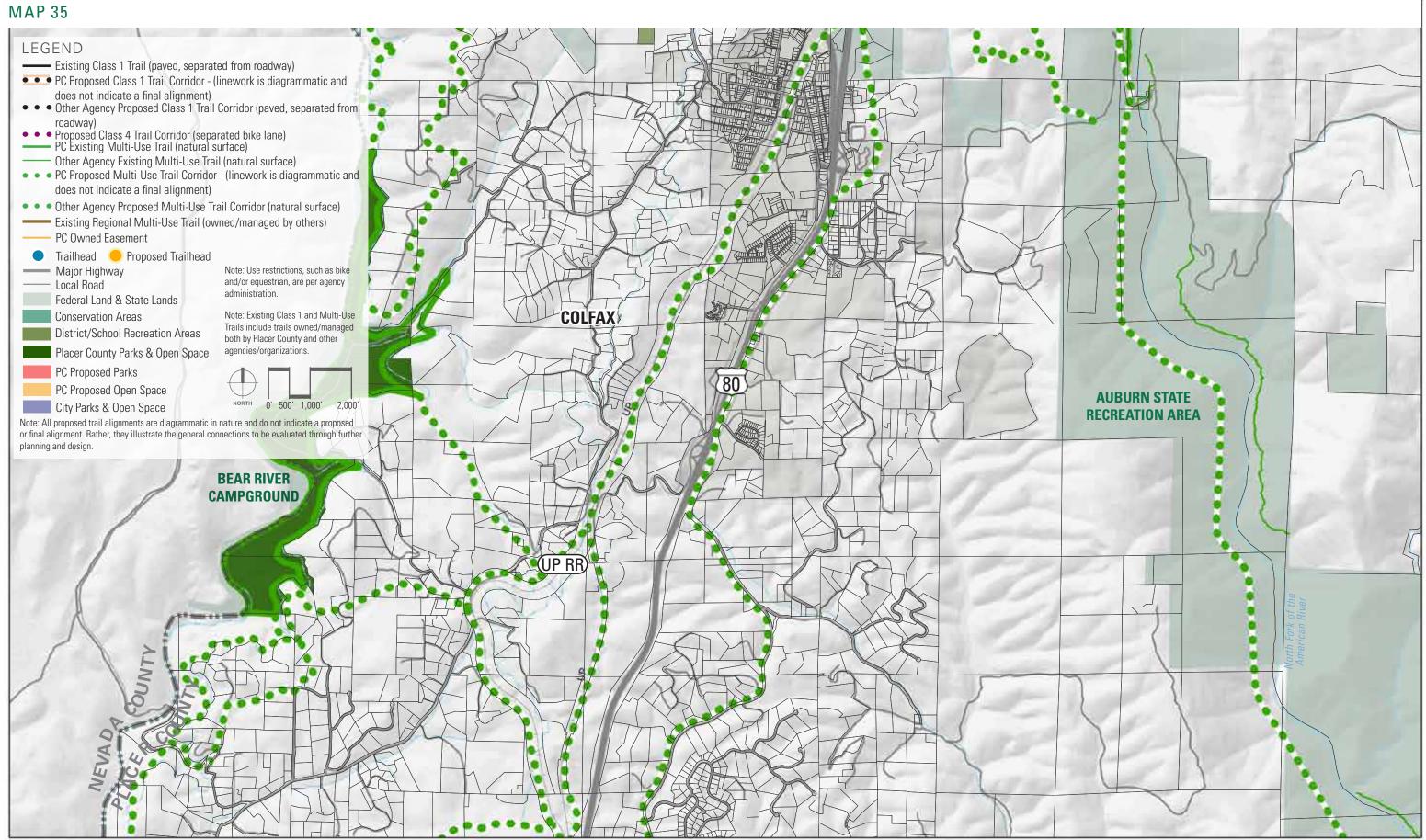
34 COUNTY OF PLACER

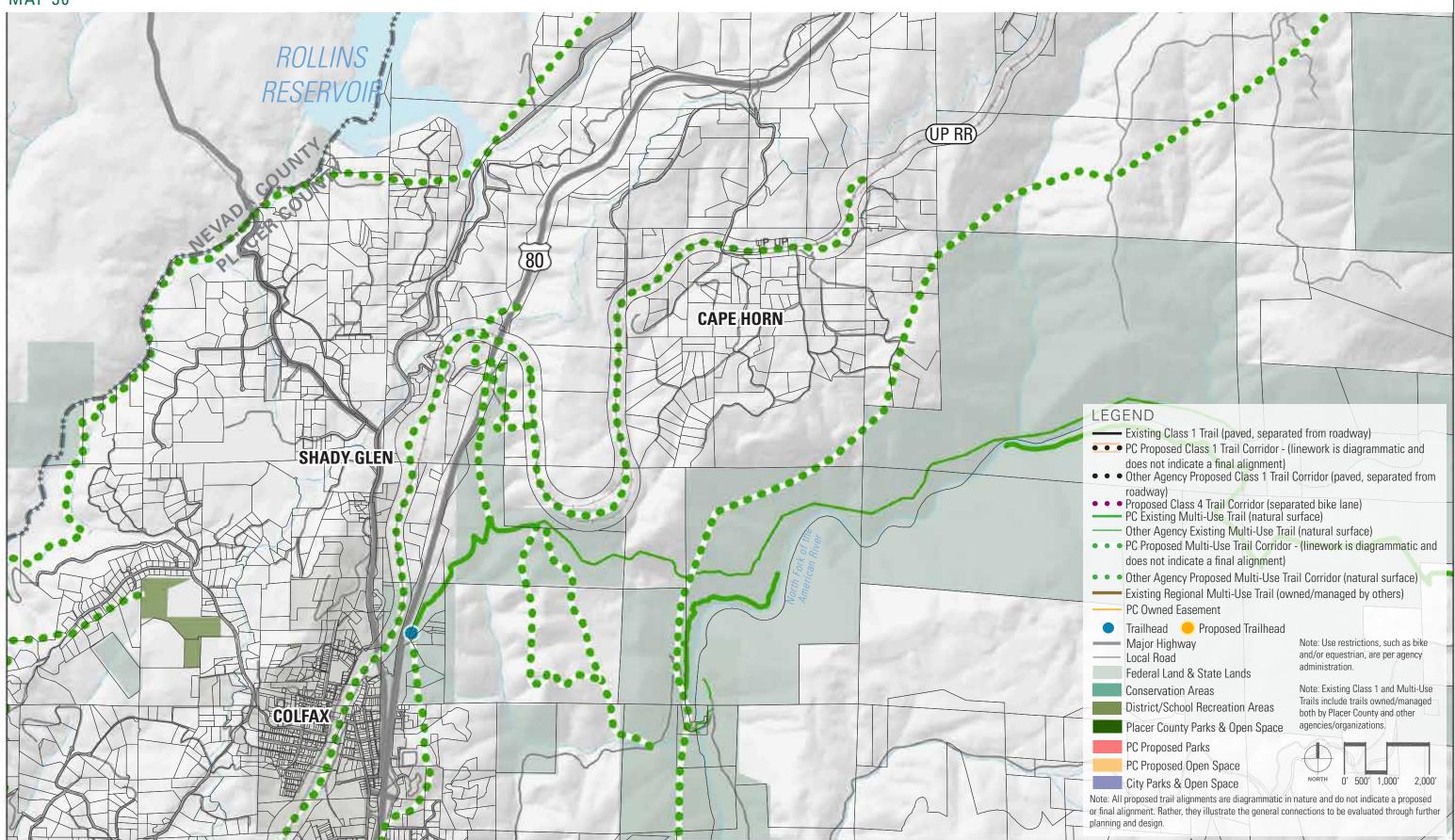


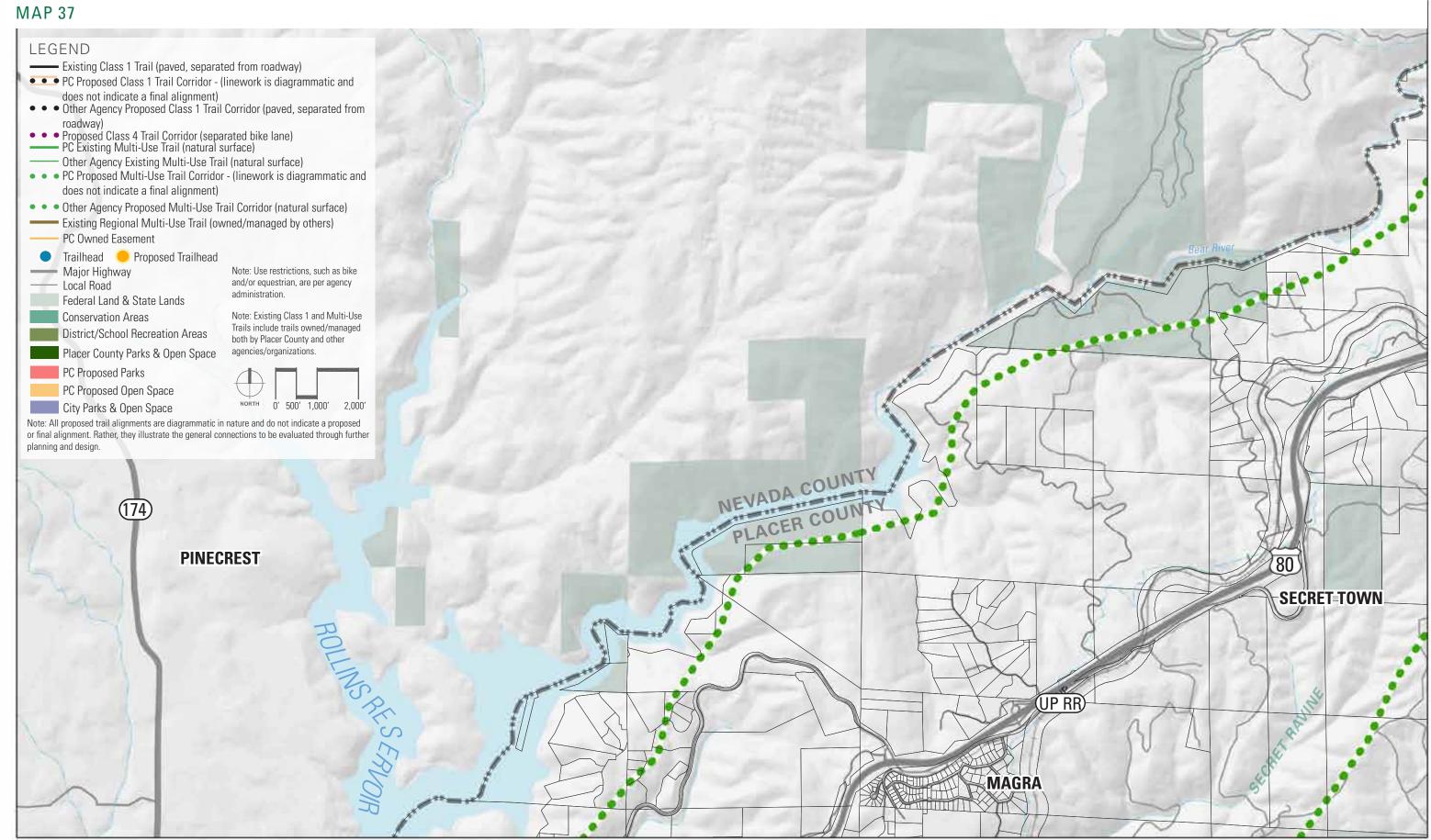




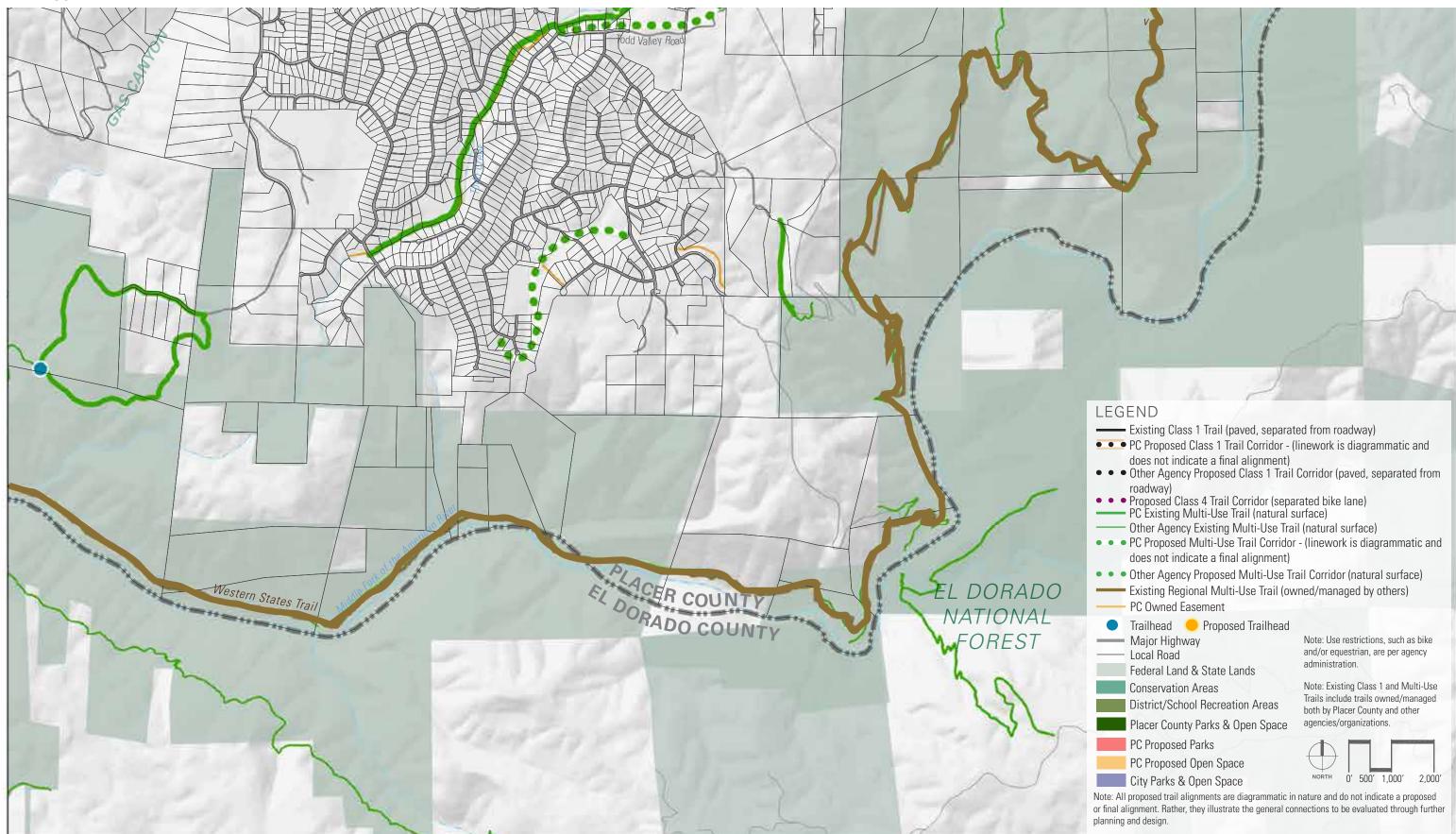
PARKS AND TRAILS MASTER PLAN: APPENDIX D 37



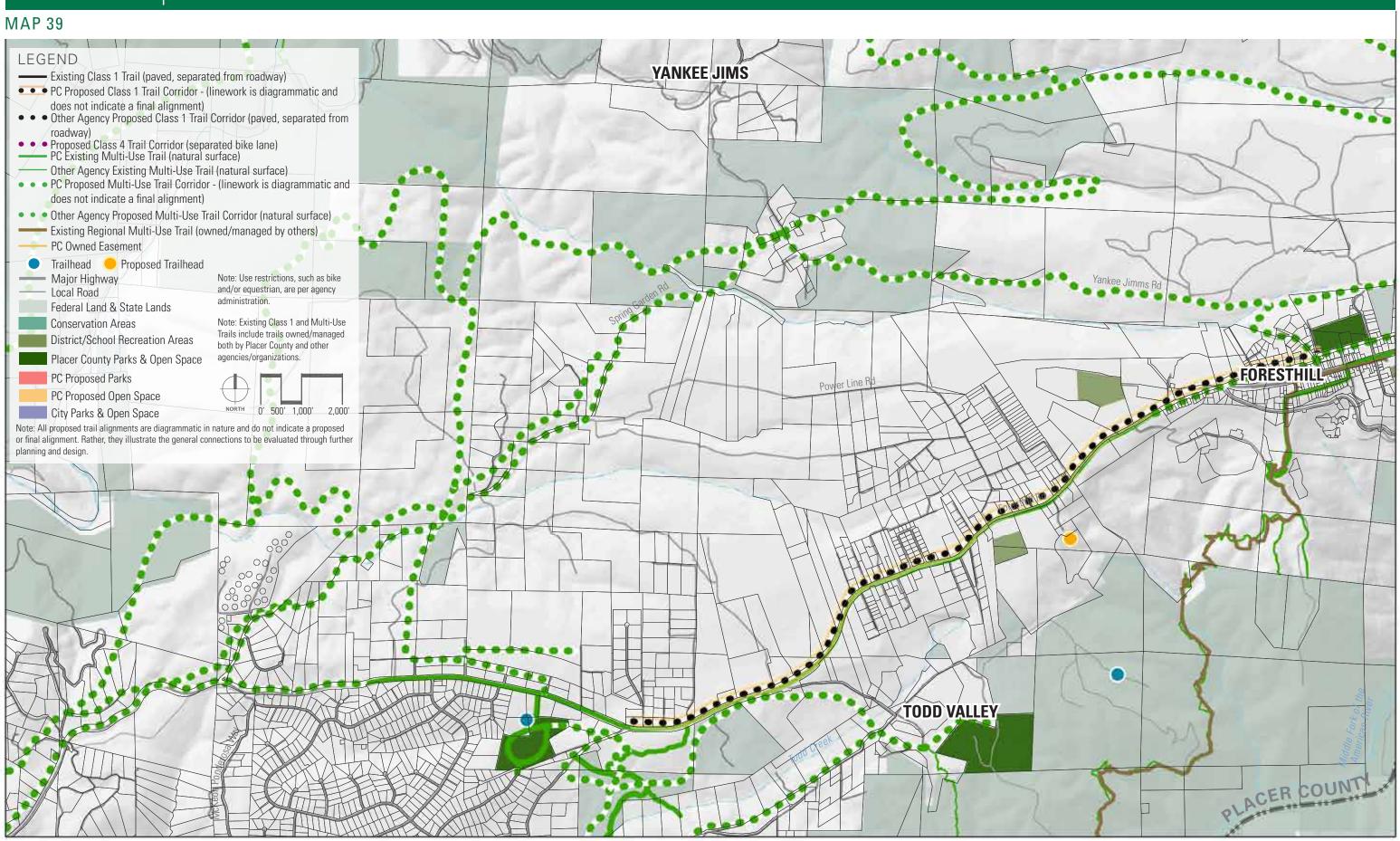


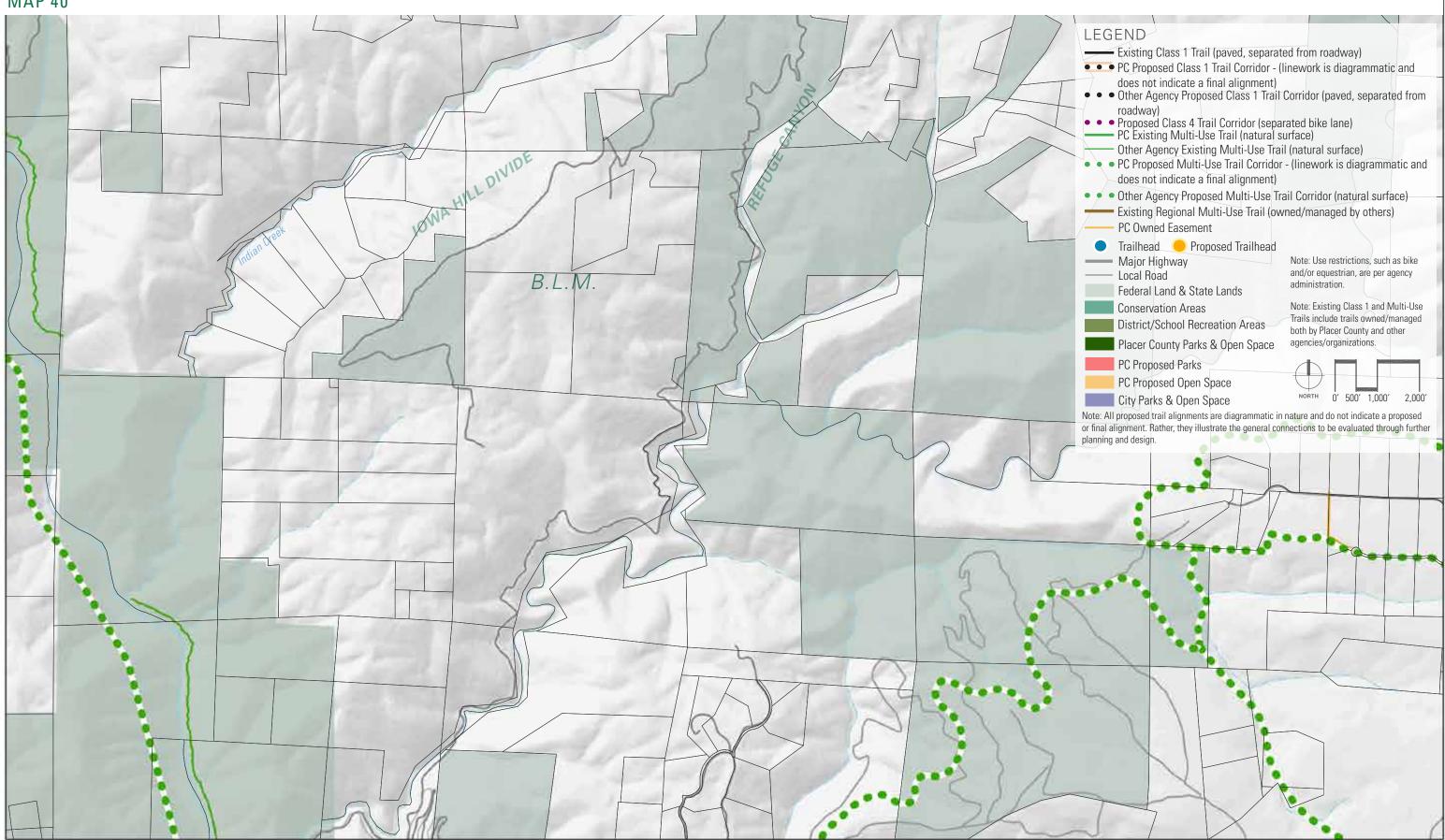


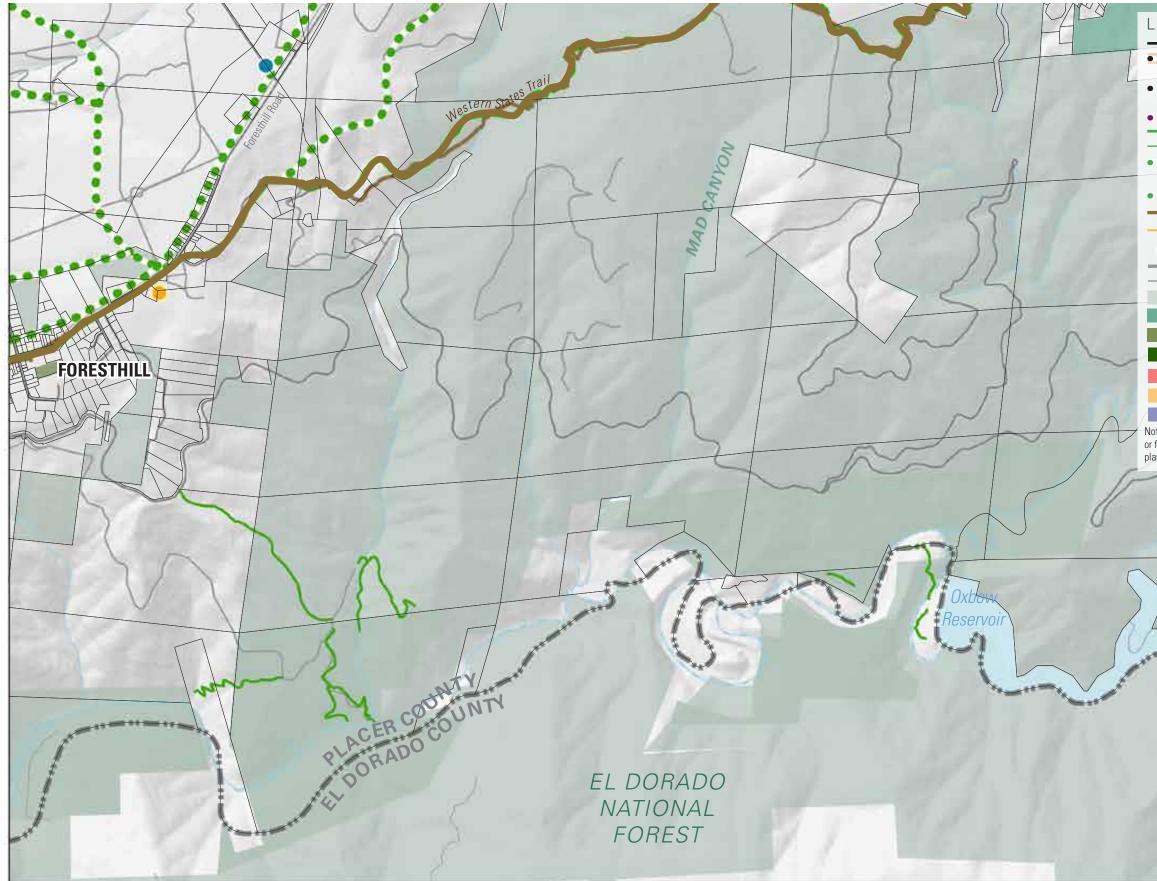
MAP 38



PARKS AND TRAILS MASTER PLAN: APPENDIX D 41

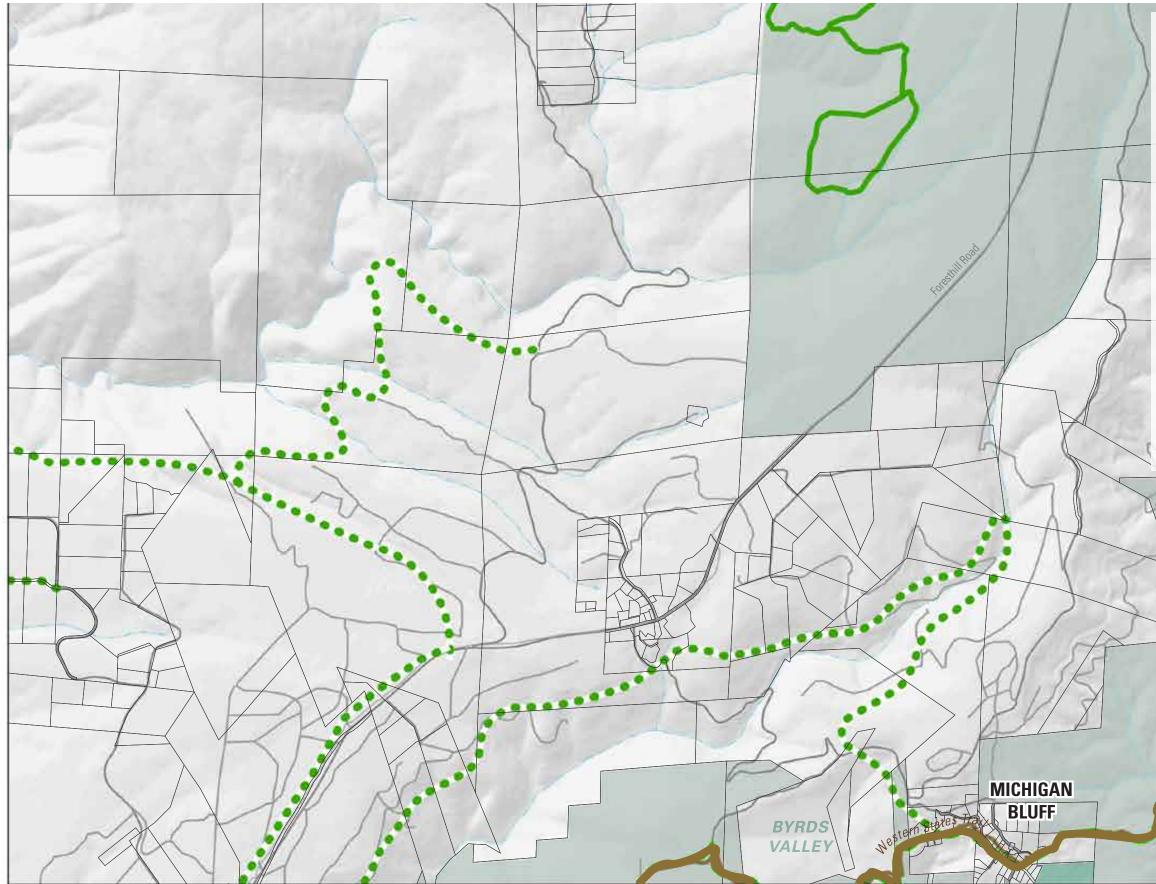






T	END			
	Existing Class 1 Trail			
	does not indicate a fi		inework is diagramma	itic and
• •	Other Agency Propos	ed Class 1 Trail	Corridor (paved, separ	ated from
	roadway)			
••	Proposed Class 4 Tra PC Existing Multi-Us	il Corridor (separ	ated bike lane)	
	Other Agency Existin			
			- (linework is diagram	matic and
	does not indicate a f	nal alignment)		
• •	o , ,		ail Corridor (natural su	
			ned/managed by othe	rs)
	PC Owned Easement			
\bullet	· · ·	osed Trailhead	Noto: Uno rostrictiono qu	ah aa hika
	Major Highway Local Road		Note: Use restrictions, su and/or equestrian, are pe	
	Federal Land & State	Lands	administration.	
	Conservation Areas		Note: Existing Class 1 and	
	District/School Recre	eation Areas	Trails include trails owned both by Placer County and	, 0
	Placer County Parks	& Open Space	agencies/organizations.	
	PC Proposed Parks			
	PC Proposed Open S	pace		
	City Parks & Open Sp	Dace	NORTH 0' 500' 1,00	0' 2,000'
		0	nature and do not indicate	
	and design.	trate the general con	nections to be evaluated th	rough further
1		1	10.000	
			IAH	F
			NATIO	NAL
			FORE	ST
2			7 10112	.01
	-	S 6	~1	1.00
	N.C.	~	2-3	
		17		
~	KTT		Sec. 1	Contract of the second
		. X.		1
		- Y		N 1
	\searrow	.)		
	1	5		
	ł	5/17		
	1	0.		-
	t.	PUD.		1
		Conp.		6
		12er		11 11
		*		1

MAP 42



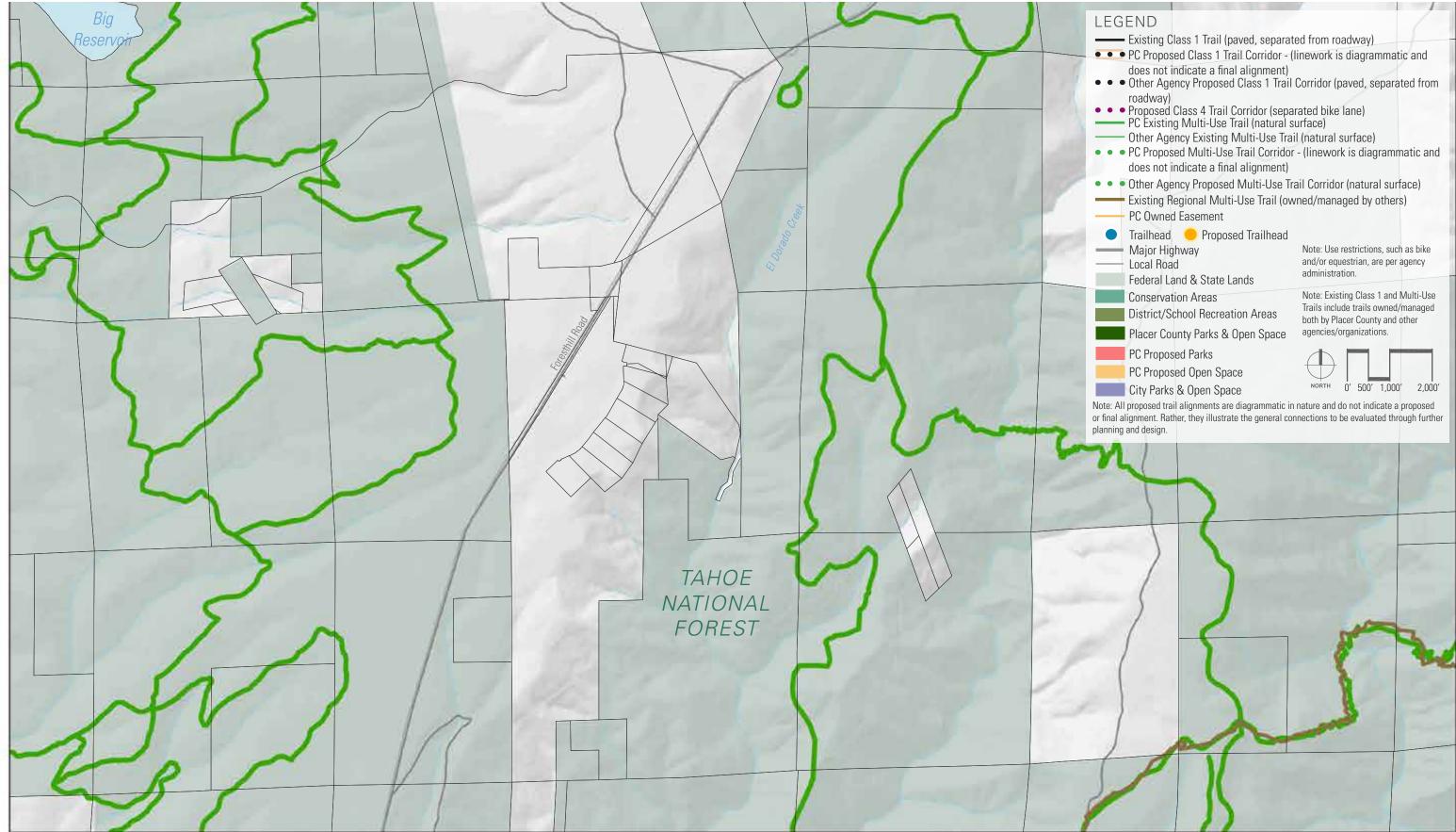
LEGEND Existing Class 1 Trail (paved, separated from roadway) ••• PC Proposed Class 1 Trail Corridor - (linework is diagrammatic and does not indicate a final alignment) Other Agency Proposed Class 1 Trail Corridor (paved, separated from roadway) Proposed Class 4 Trail Corridor (separated bike lane) PC Existing Multi-Use Trail (natural surface) Other Agency Existing Multi-Use Trail (natural surface) PC Proposed Multi-Use Trail Corridor - (linework is diagrammatic and does not indicate a final alignment) • • • Other Agency Proposed Multi-Use Trail Corridor (natural surface) Existing Regional Multi-Use Trail (owned/managed by others) PC Owned Easement Trailhead | Proposed Trailhead Major Highway Note: Use restrictions, such as bike and/or equestrian, are per agency Local Road administration. Federal Land & State Lands Note: Existing Class 1 and Multi-Use Conservation Areas Trails include trails owned/managed District/School Recreation Areas both by Placer County and other agencies/organizations. Placer County Parks & Open Space PC Proposed Parks PC Proposed Open Space NORTH 2.000' City Parks & Open Space 0' 500' 1 000' Note: All proposed trail alignments are diagrammatic in nature and do not indicate a proposed or final alignment. Rather, they illustrate the general connections to be evaluated through further planning and design. TAHOE NATIONAL FOREST

CANYO

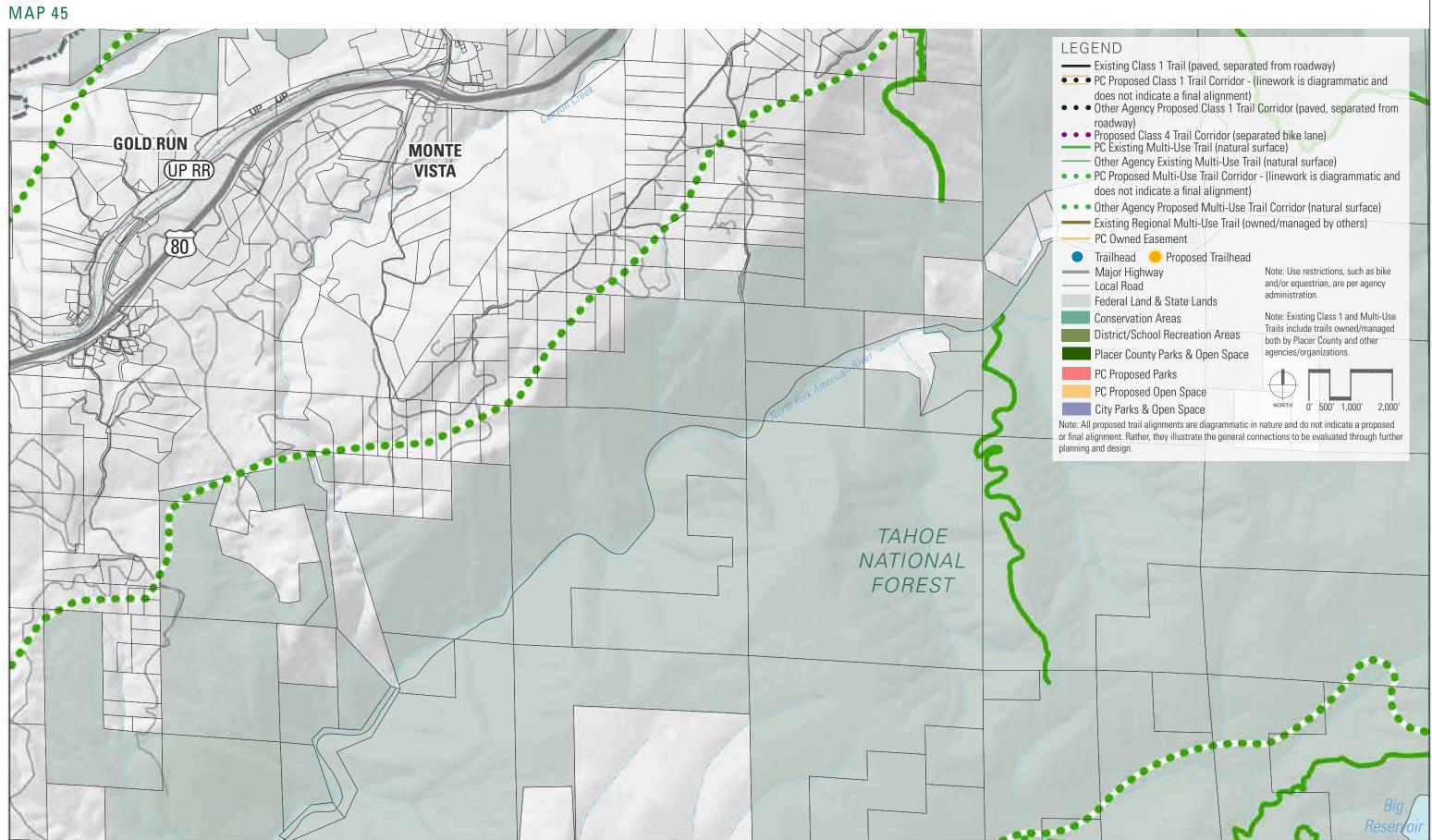
ORADO

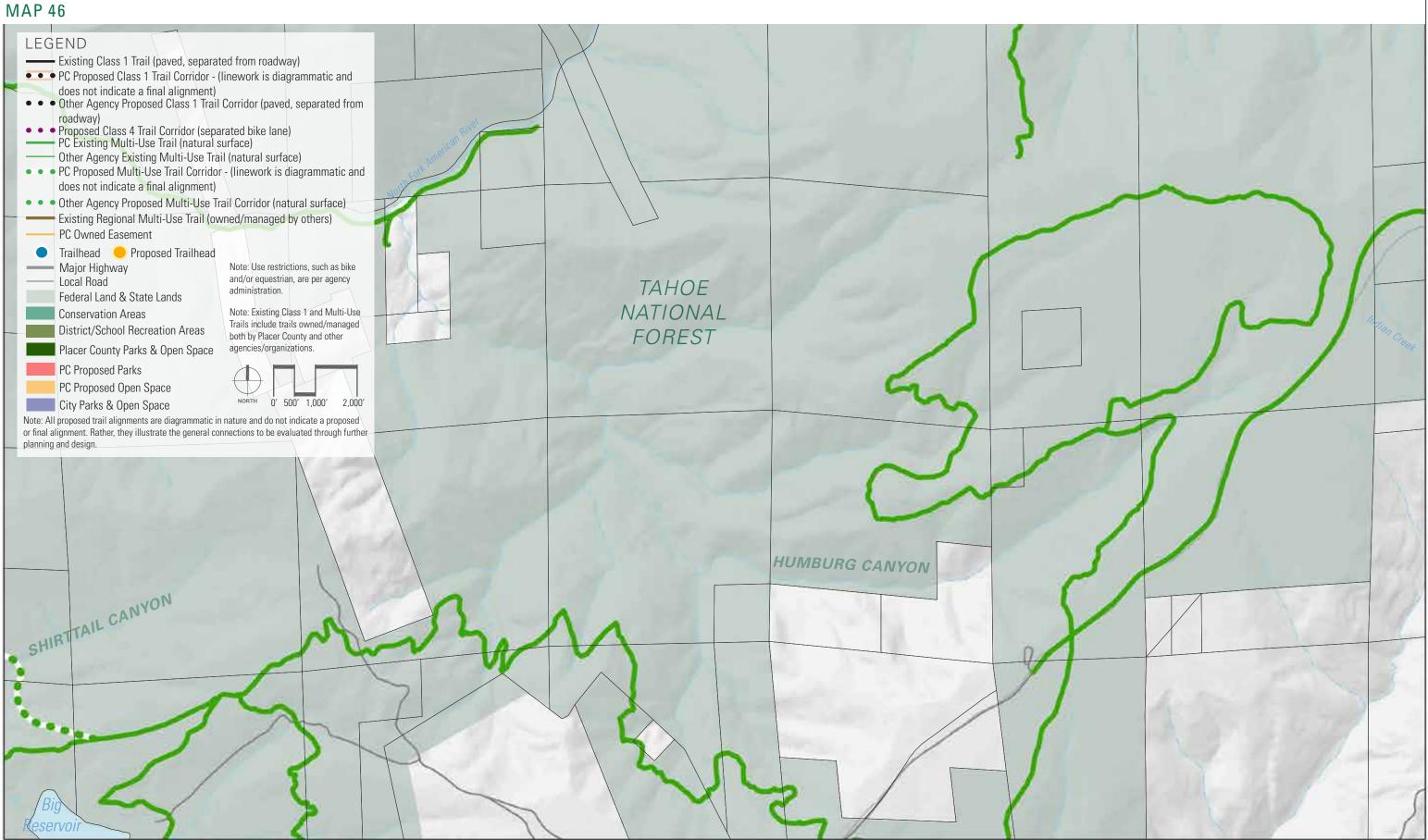
	l l			
LEGEND				·20
Existing Class 1 Trail (paved, separated from roadway)				
••• PC Proposed Class 1 Trail Corridor - (linework is diagrammatic and	L		//	
 does not indicate a final alignment) Other Agency Proposed Class 1 Trail Corridor (paved, separated from 				
• • Other Agency Proposed Class 1 Trail Corridor (paved, separated from				
roadway)				
 Proposed Class 4 Trail Corridor (separated bike lane) PC Existing Multi-Use Trail (natural surface) 			Sugar	r Pine
Other Agency Existing Multi-Use Trail (natural surface)			- Rese	
• • PC Proposed Multi-Use Trail Corridor - (linework is diagrammatic and				
does not indicate a final alignment)				
Other Agency Proposed Multi-Use Trail Corridor (natural surface)				-
Existing Regional Multi-Use Trail (owned/managed by others) PC Owned Easement		× · /		
	Z			
Trailhead Proposed Trailhead Major Highway Note: Use restrictions, such as bike				
and/or equestrian, are per agency				<u> </u>
Federal Land & State Lands administration.		5		
Conservation Areas Note: Existing Class 1 and Multi-Use		X		
District/School Recreation Areas Trails include trails owned/managed both by Placer County and other				
Placer County Parks & Open Space agencies/organizations.		$\langle \rangle \rangle \langle \rangle$		S
PC Proposed Parks				
PC Proposed Open Space	X K) - V			
City Parks & Open Space				
Note: All proposed trail alignments are diagrammatic in nature and do not indicate a proposed		N / LIA		
or final alignment. Rather, they illustrate the general connections to be evaluated through further	XX	THE THE		and the second second
planning and design.				
		R HI		TALIO
	\wedge			TAHOL
				-NATION
				FORES
IOWATT				TONLS
		1		
	KY I			
			No I all a	
	K I F			
				the second second
	XI F			

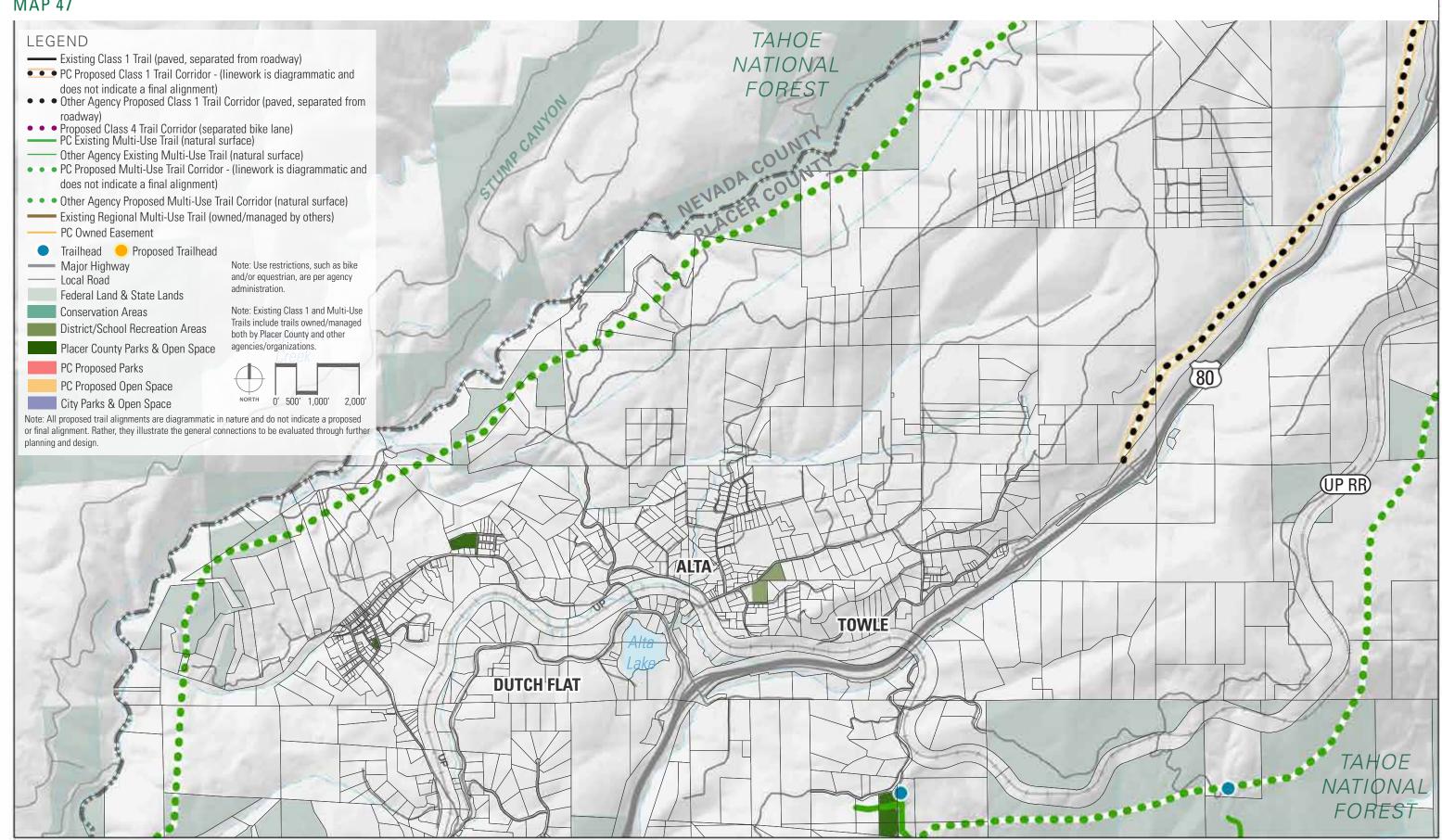


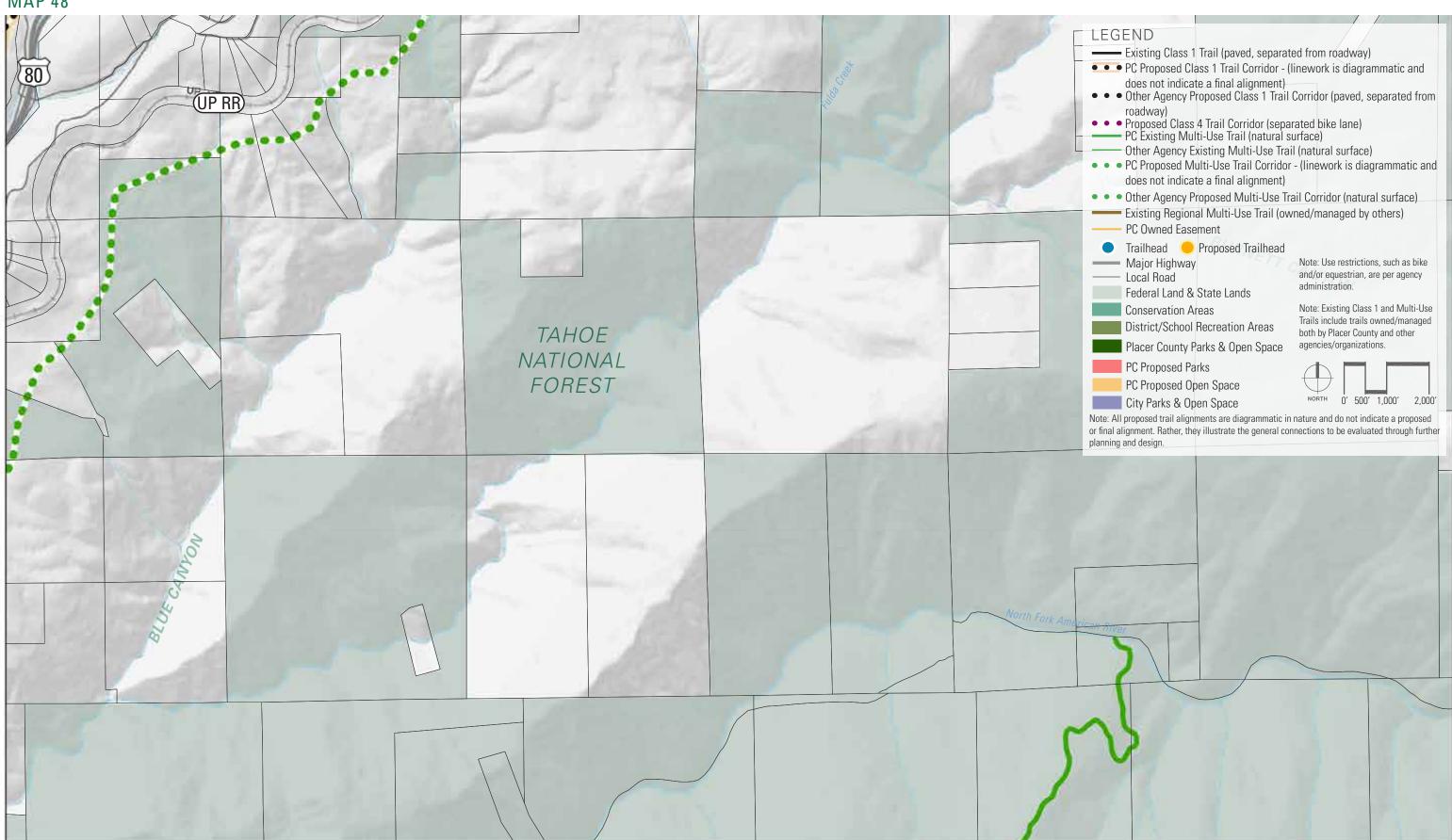


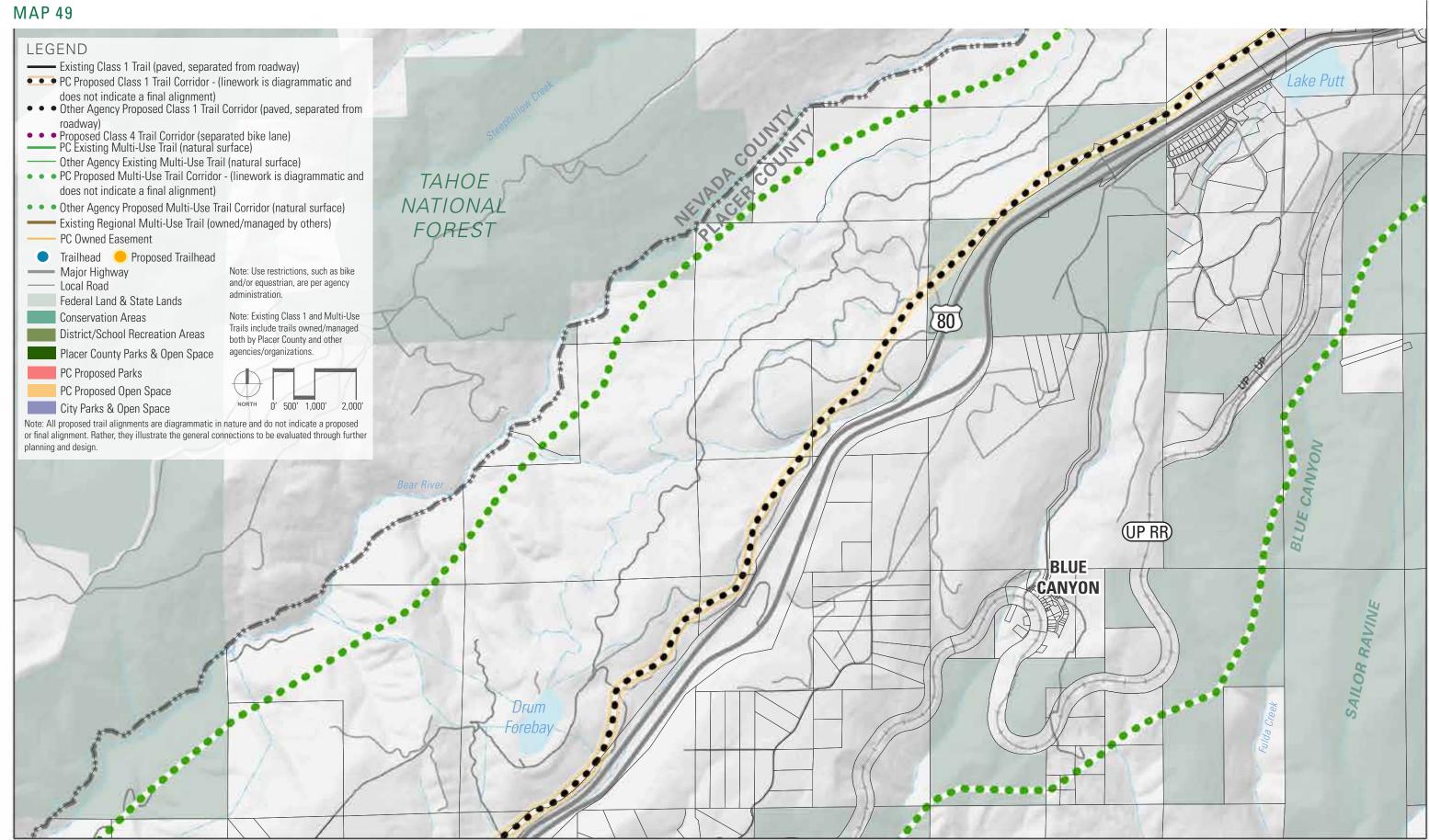
LEGEND			
Existing Class 1 Trail (paved, separated from roadway)			
• • • PC Proposed Class 1 Trail Corridor - (linework is diagrammatic and			
does not indicate a final alignment)			
 Other Agency Proposed Class 1 Trail Corridor (paved, separated from readuced) 			
 roadway) Proposed Class 4 Trail Corridor (separated bike lane) 			
PC Existing Multi-Use Trail (natural surface)			
Other Agency Existing Multi-Use Trail (natural surface)			
 PC Proposed Multi-Use Trail Corridor - (linework is diagrammatic and does not indicate a final alignment) 			
 Other Agency Proposed Multi-Use Tra 	ail Corridor (natural surface)		
Existing Regional Multi-Use Trail (owned/managed by others)			
PC Owned Easement			
Trailhead Proposed Trailhead			
Major Highway	Note: Use restrictions, such as bike		
Local Road	and/or equestrian, are per agency administration.		
Federal Land & State Lands	Neter Evistics Olars 1 and Multi Llas		
Conservation Areas	Note: Existing Class 1 and Multi-Use Trails include trails owned/managed		
District/School Recreation Areas	both by Placer County and other		
Placer County Parks & Open Space	agencies/organizations.		
PC Proposed Parks			
PC Proposed Open Space	∇		
City Parks & Open Space	^{NORTH} 0' 500' 1,000' 2,000'		
Note: All proposed trail alignments are diagrammatic in or final alignment. Rather, they illustrate the general con			
planning and design.			

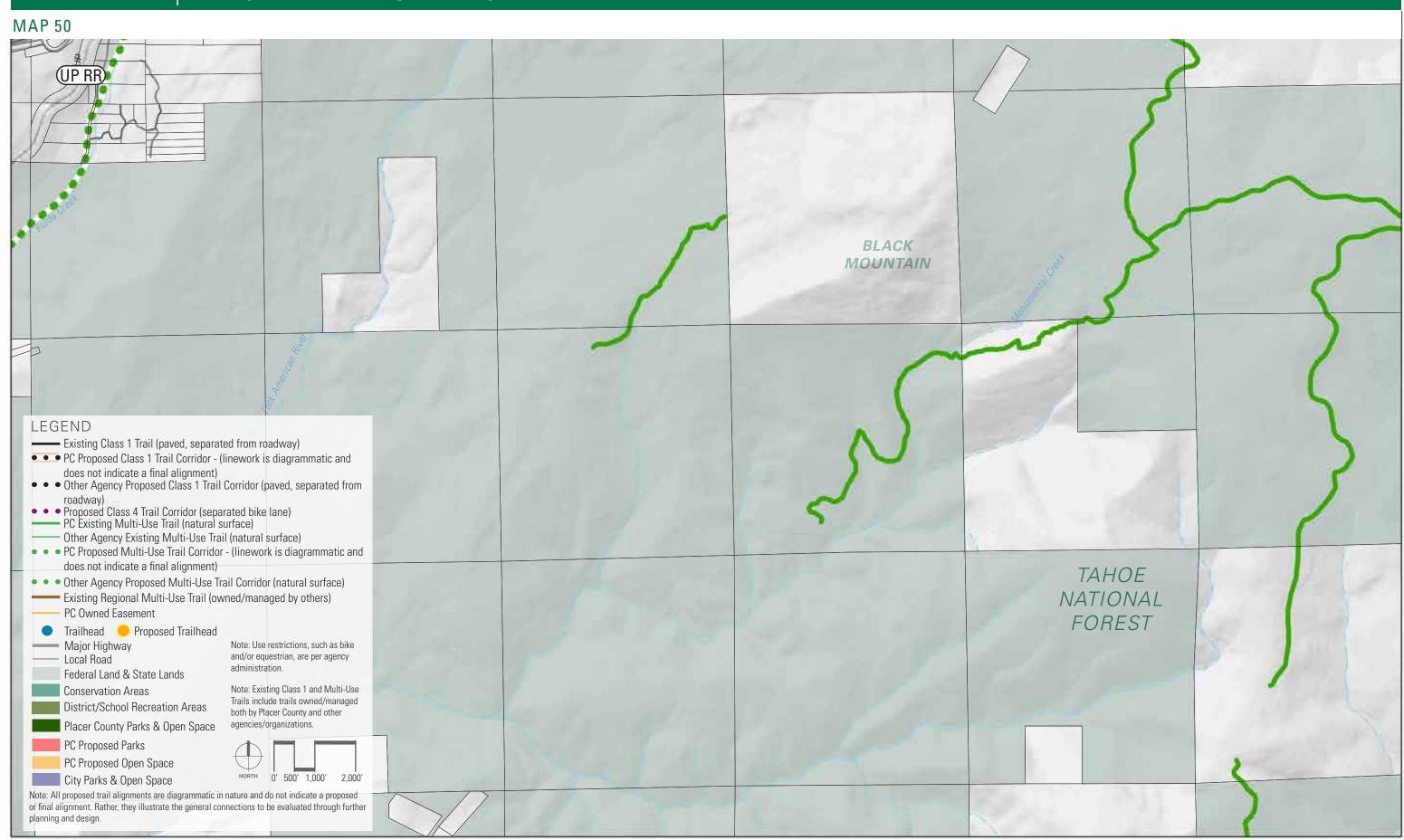


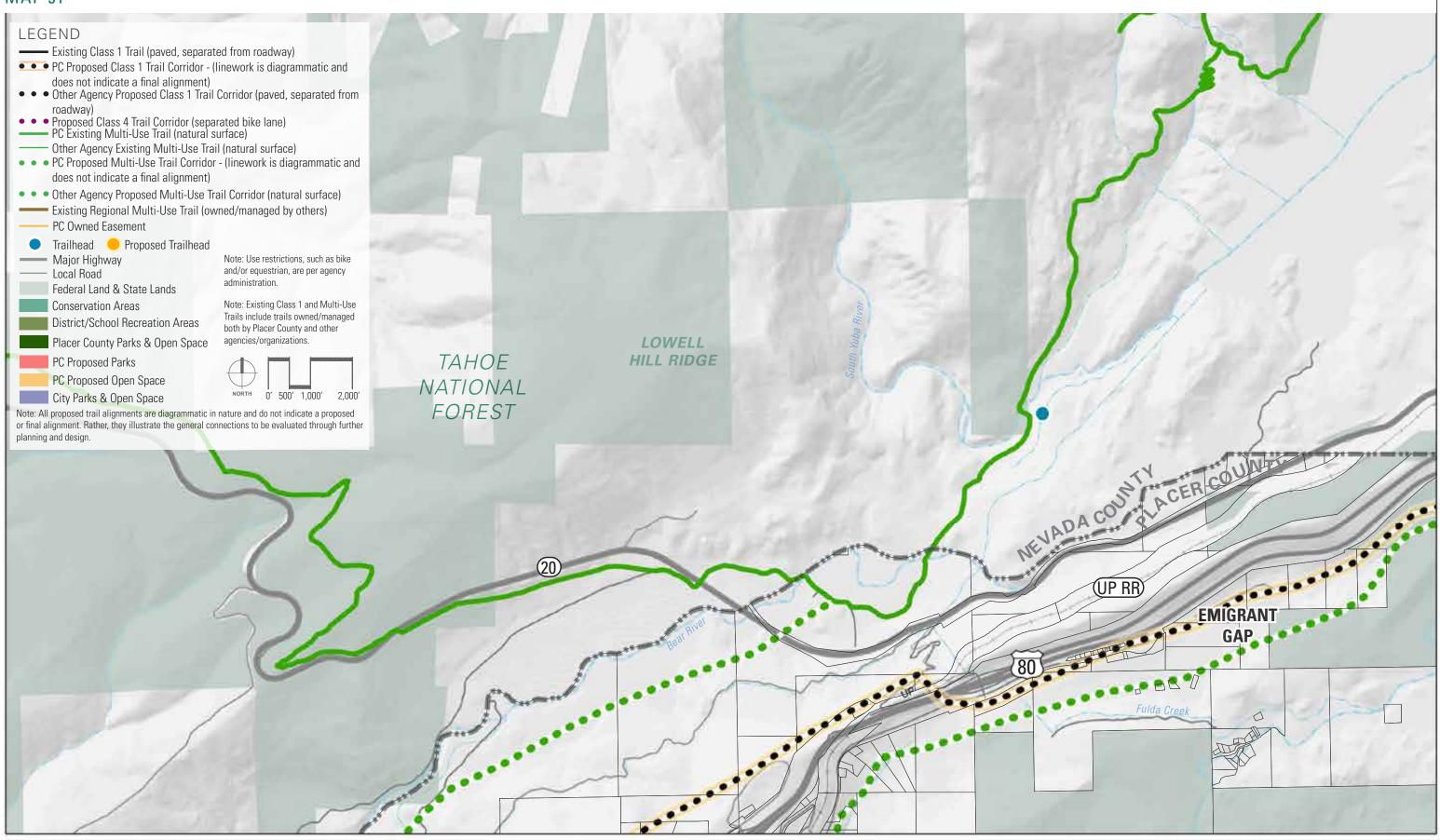


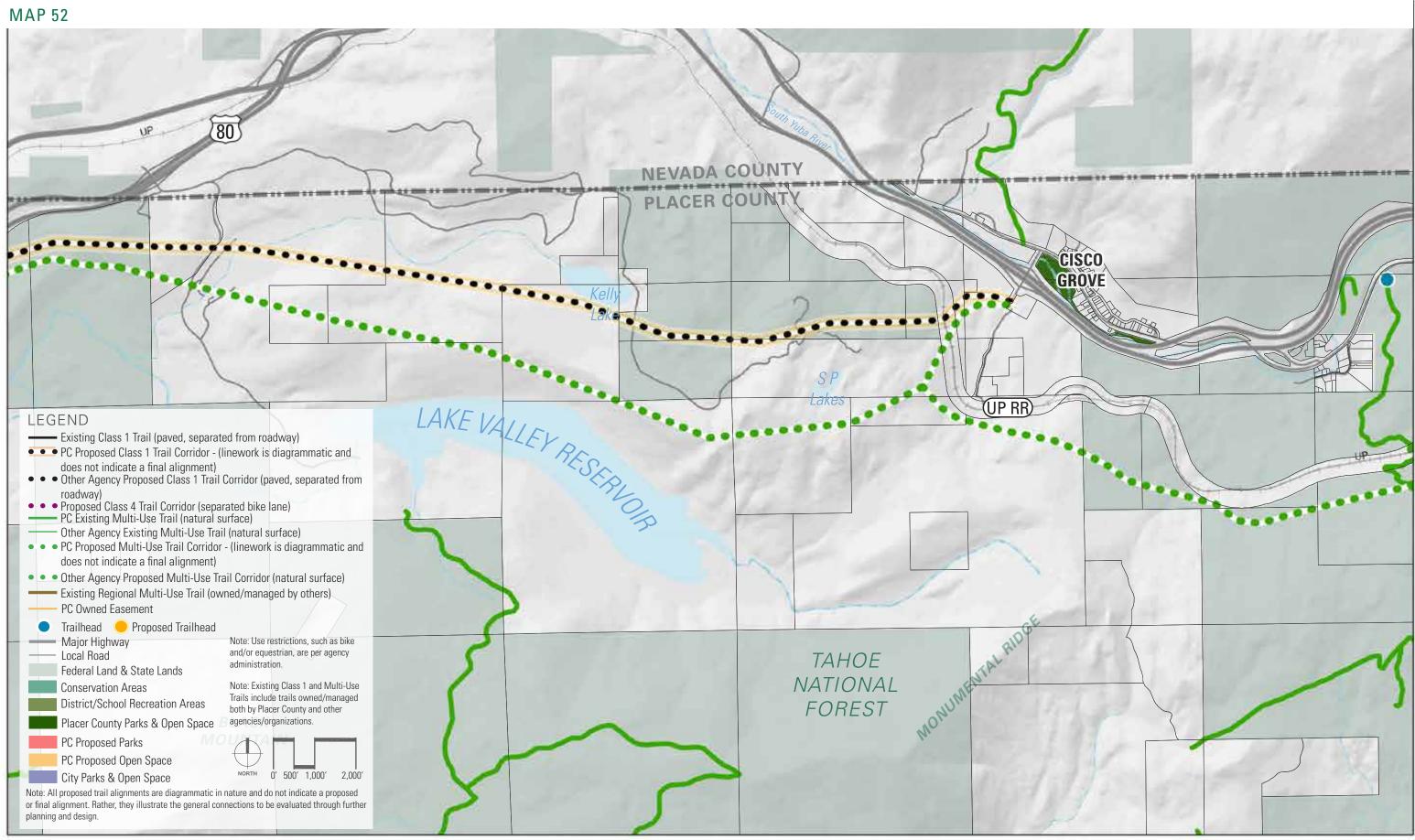




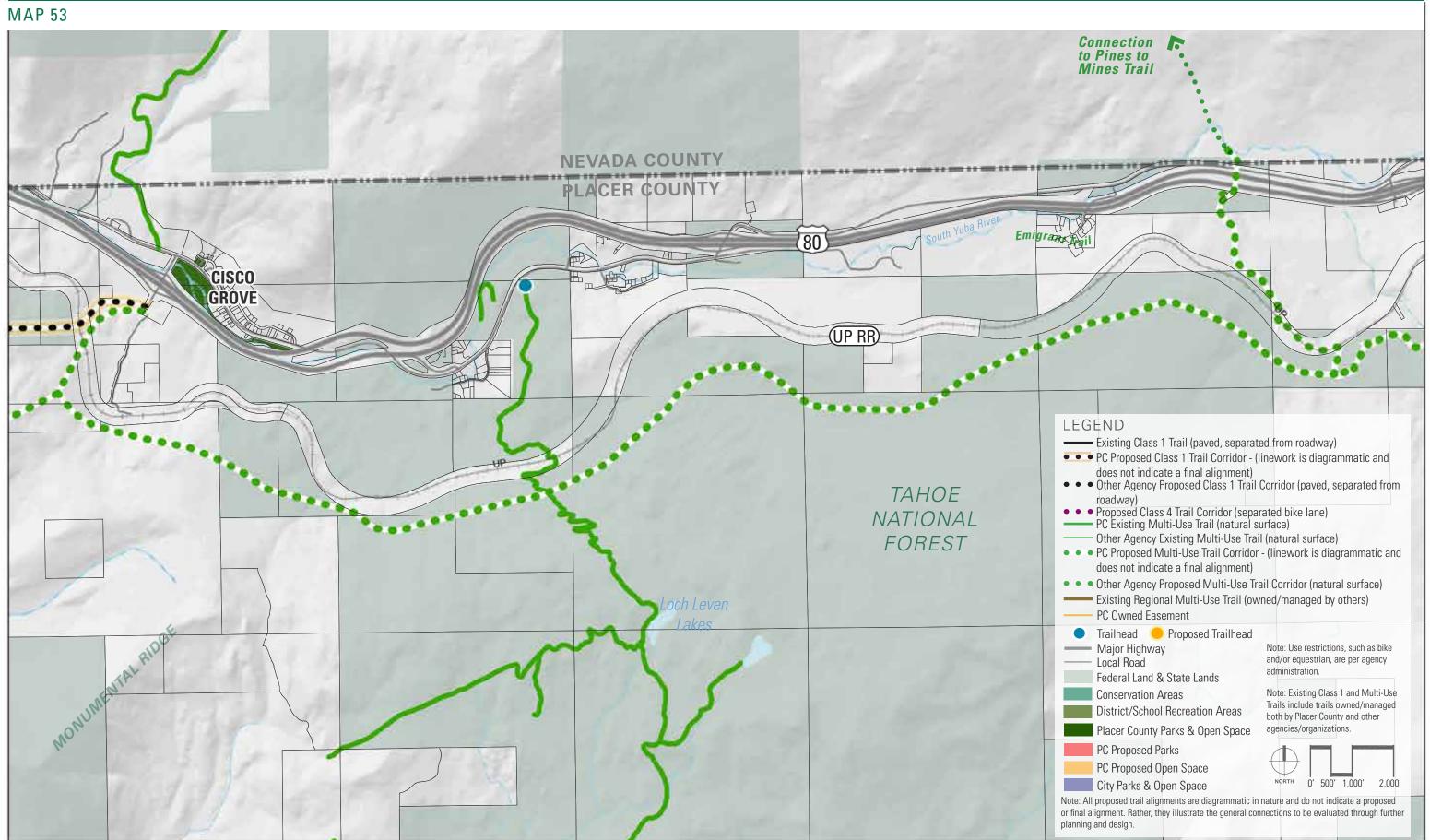


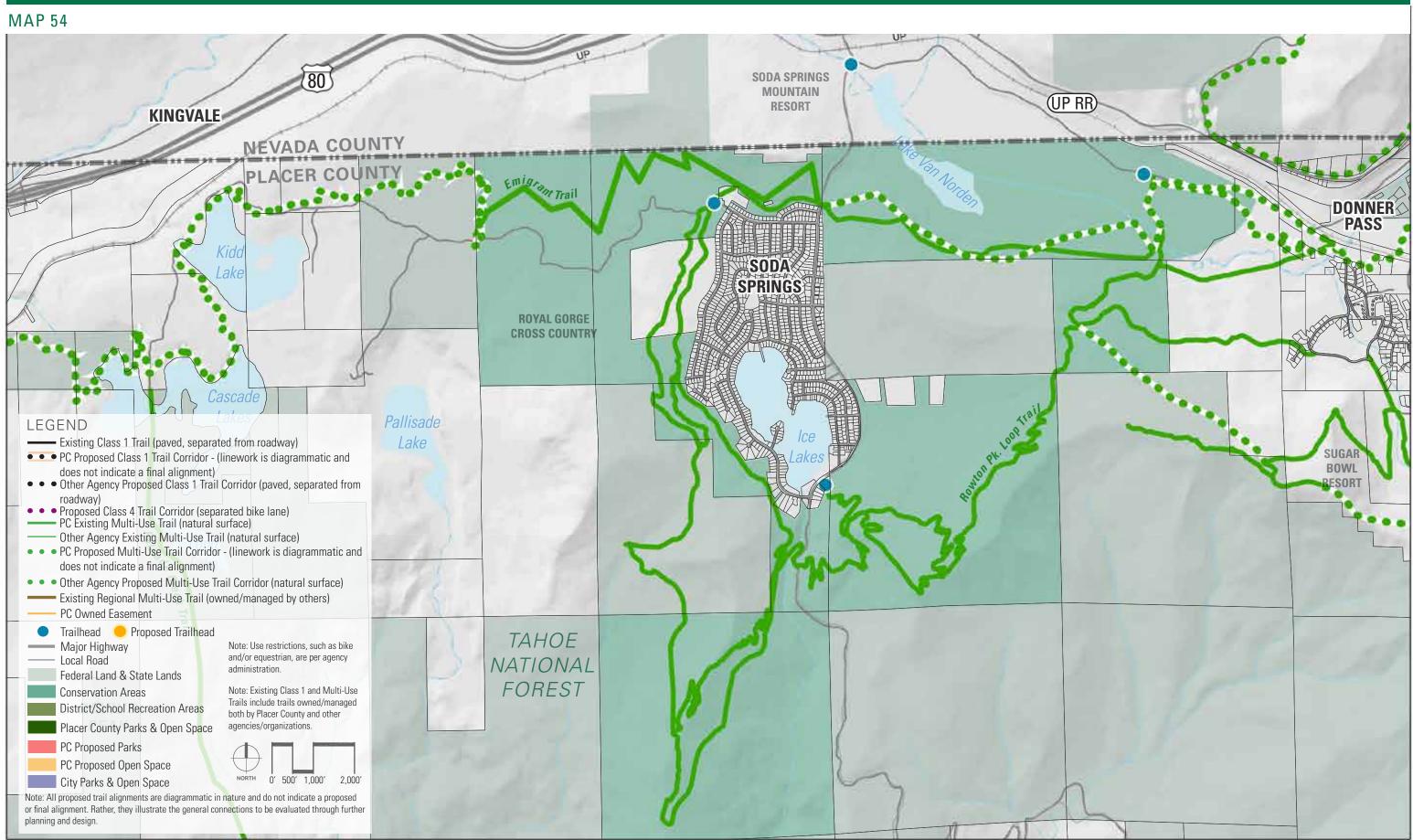




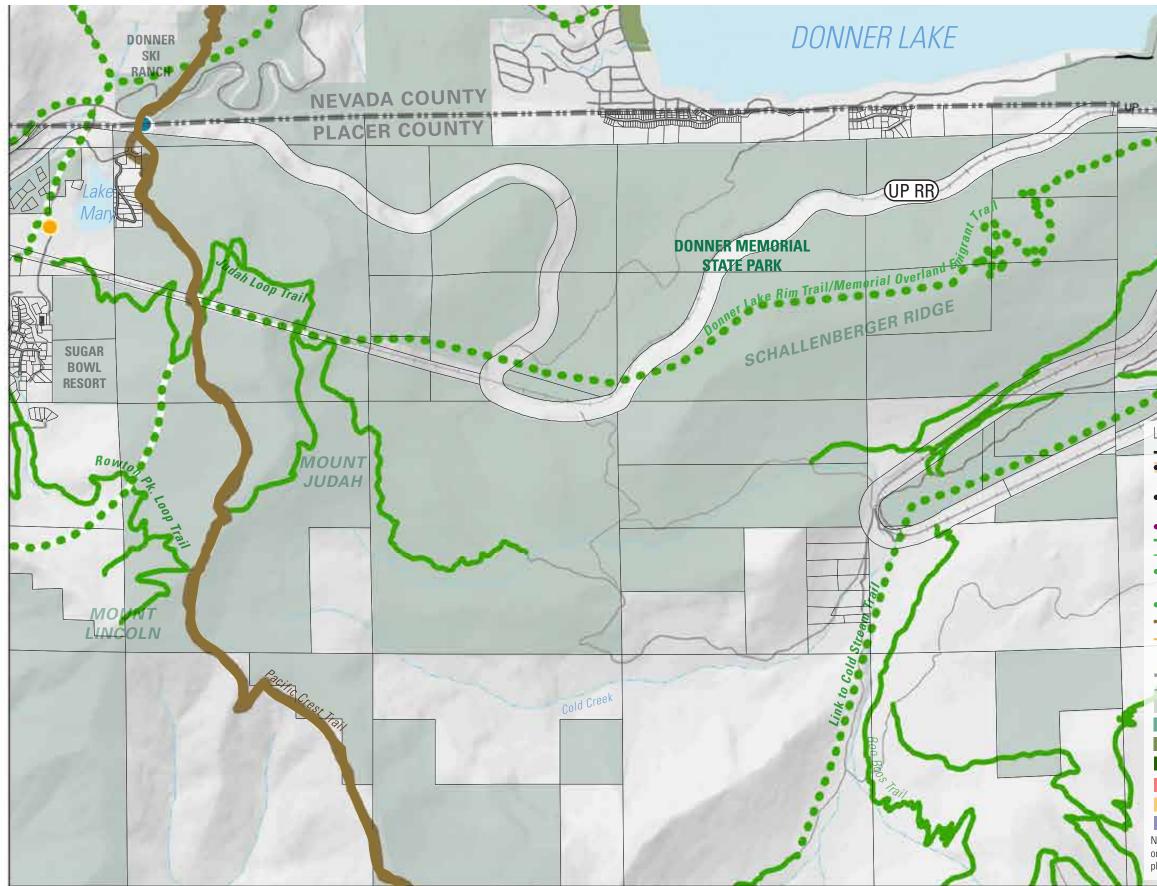


PARKS AND TRAILS MASTER PLAN: APPENDIX D 55

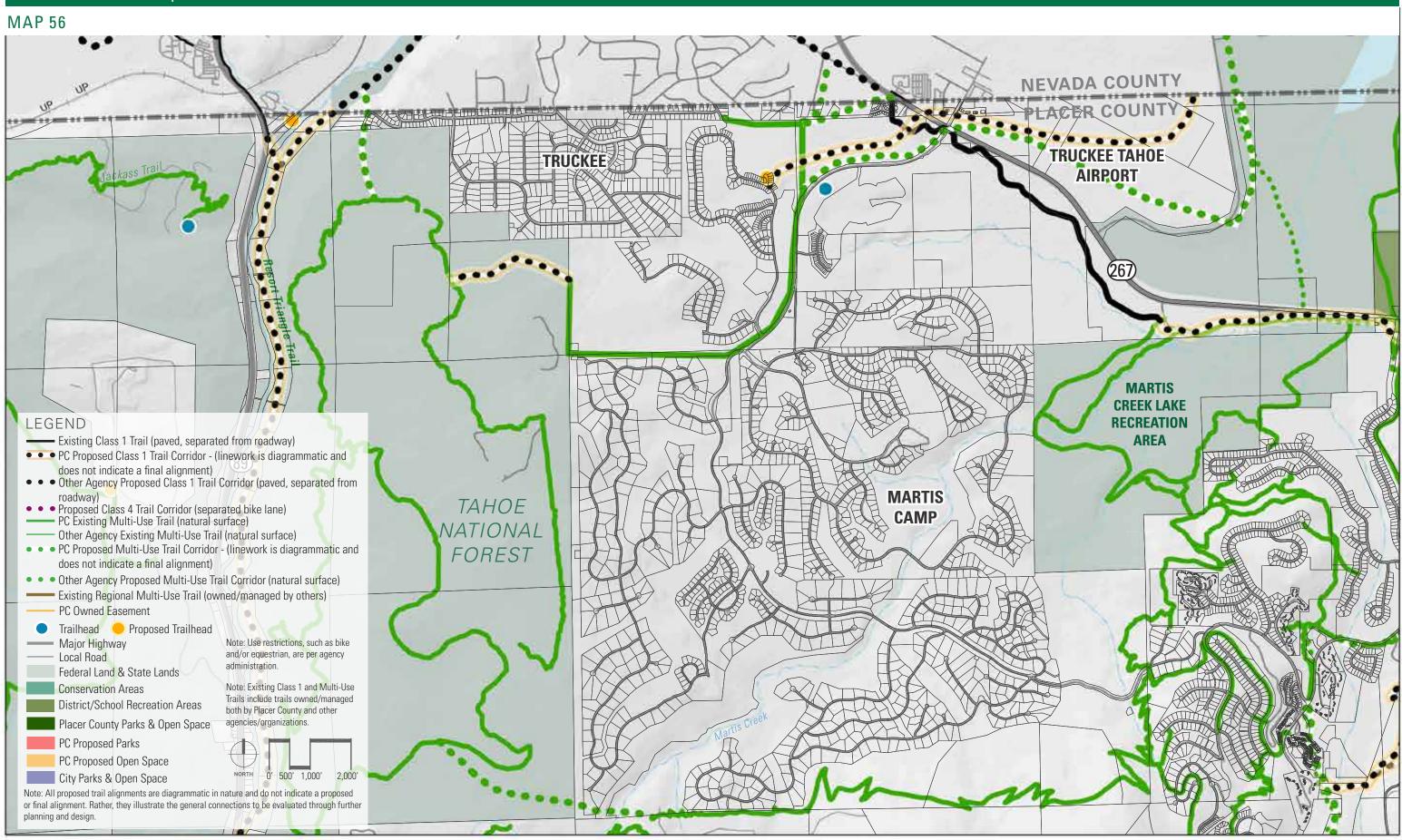


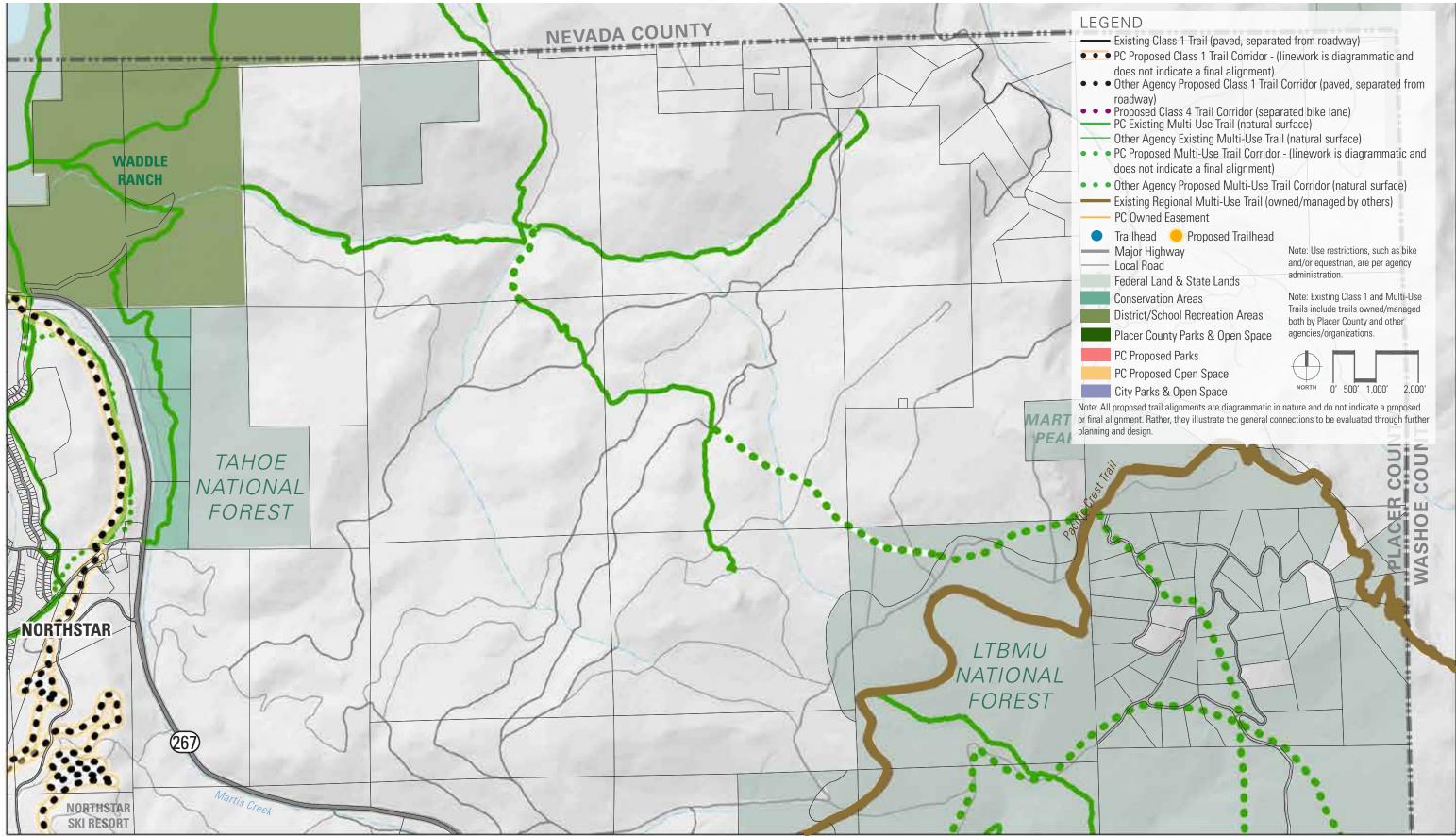


PARKS AND TRAILS MASTER PLAN: APPENDIX D 57

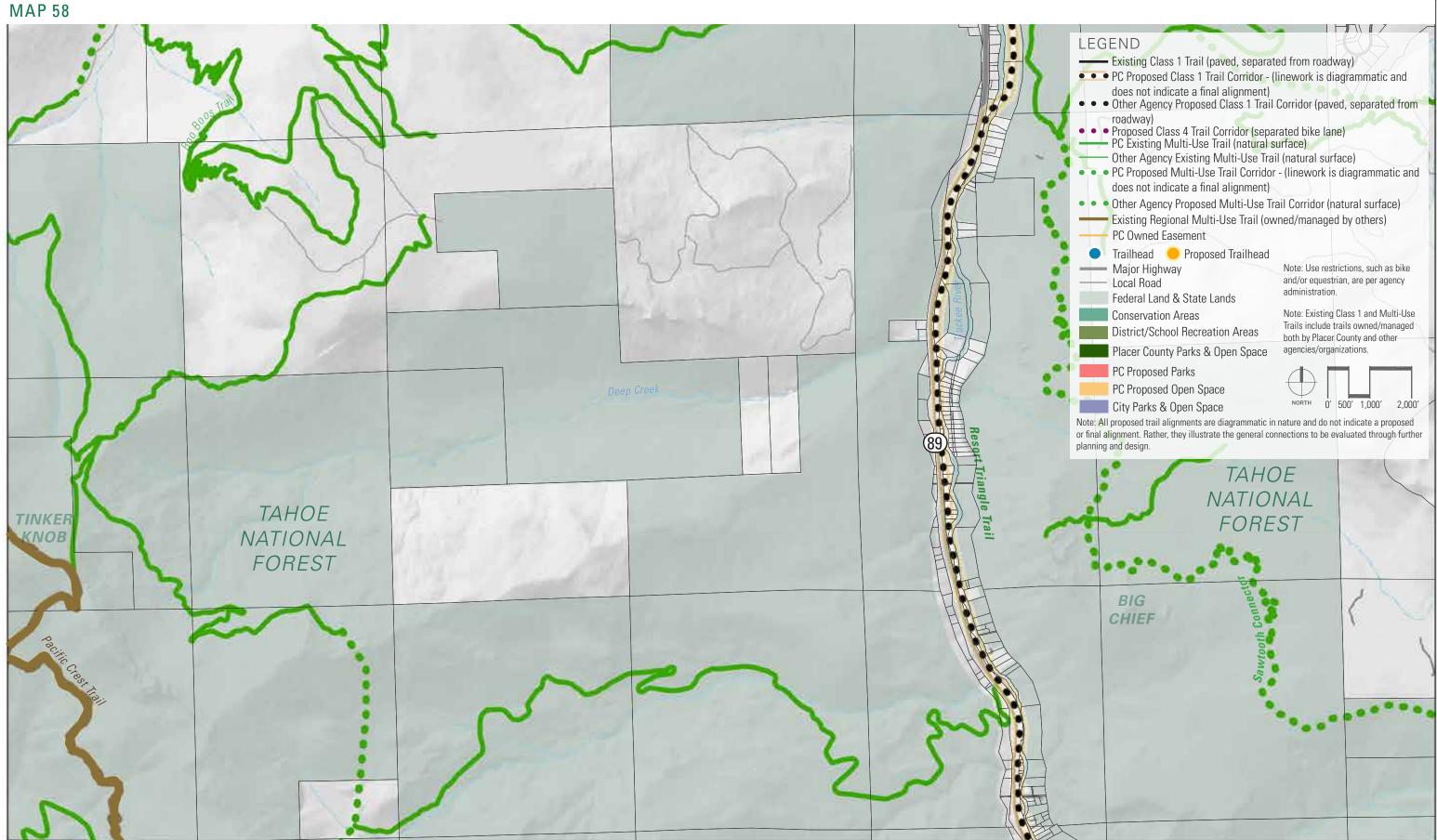


20		
	Jackass Trail	
275	TAHOE NATIONAL FOREST	
EGEND	R	
 GEND Existing Class 1 Trail (paved, separated from roadway) PC Proposed Class 1 Trail Corridor - (linework is diagrammatic and does not indicate a final alignment) Other Agency Proposed Class 1 Trail Corridor (paved, separated from roadway) Proposed Class 4 Trail Corridor (separated bike lane) 		
 PC Existing Multi-Use Trail (natural su Other Agency Existing Multi-Use Trai PC Proposed Multi-Use Trail Corridor does not indicate a final alignment) Other Agency Proposed Multi-Use Trail 	l (natural surface) - (linework is diagrammatic and ail Corridor (natural surface)	
 Existing Regional Multi-Use Trail (ow PC Owned Easement Trailhead Proposed Trailhead Major Highway Local Road Eaderal Local & State Londo 	Note: Use restrictions, such as bike and/or equestrian, are per agency administration.	
Federal Land & State Lands Conservation Areas District/School Recreation Areas Placer County Parks & Open Space	Note: Existing Class 1 and Multi-Use Trails include trails owned/managed both by Placer County and other agencies/organizations.	
PC Proposed Parks PC Proposed Open Space City Parks & Open Space ote: All proposed trail alignments are diagrammatic in final alignment. Rather, they illustrate the general con anning and design.		

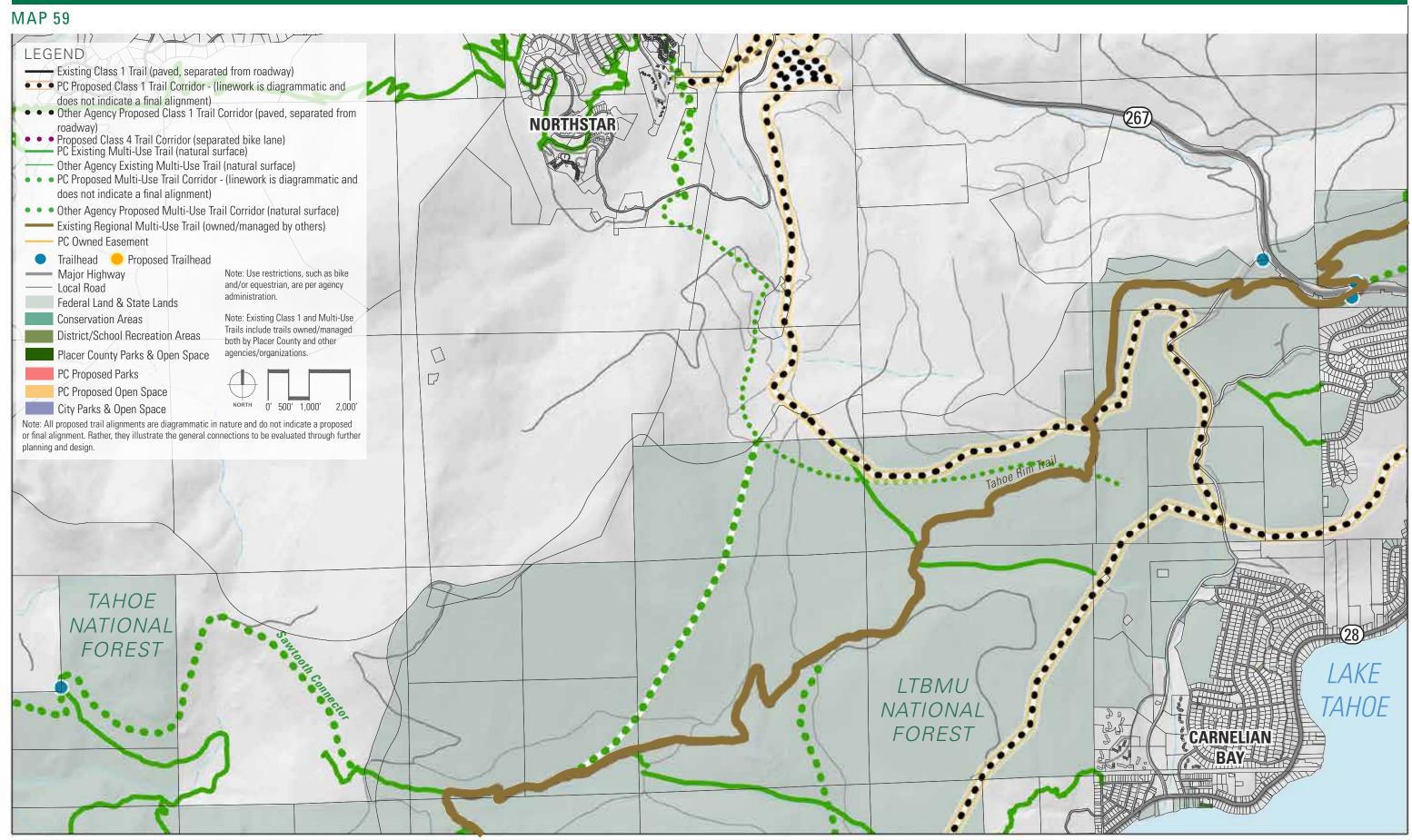


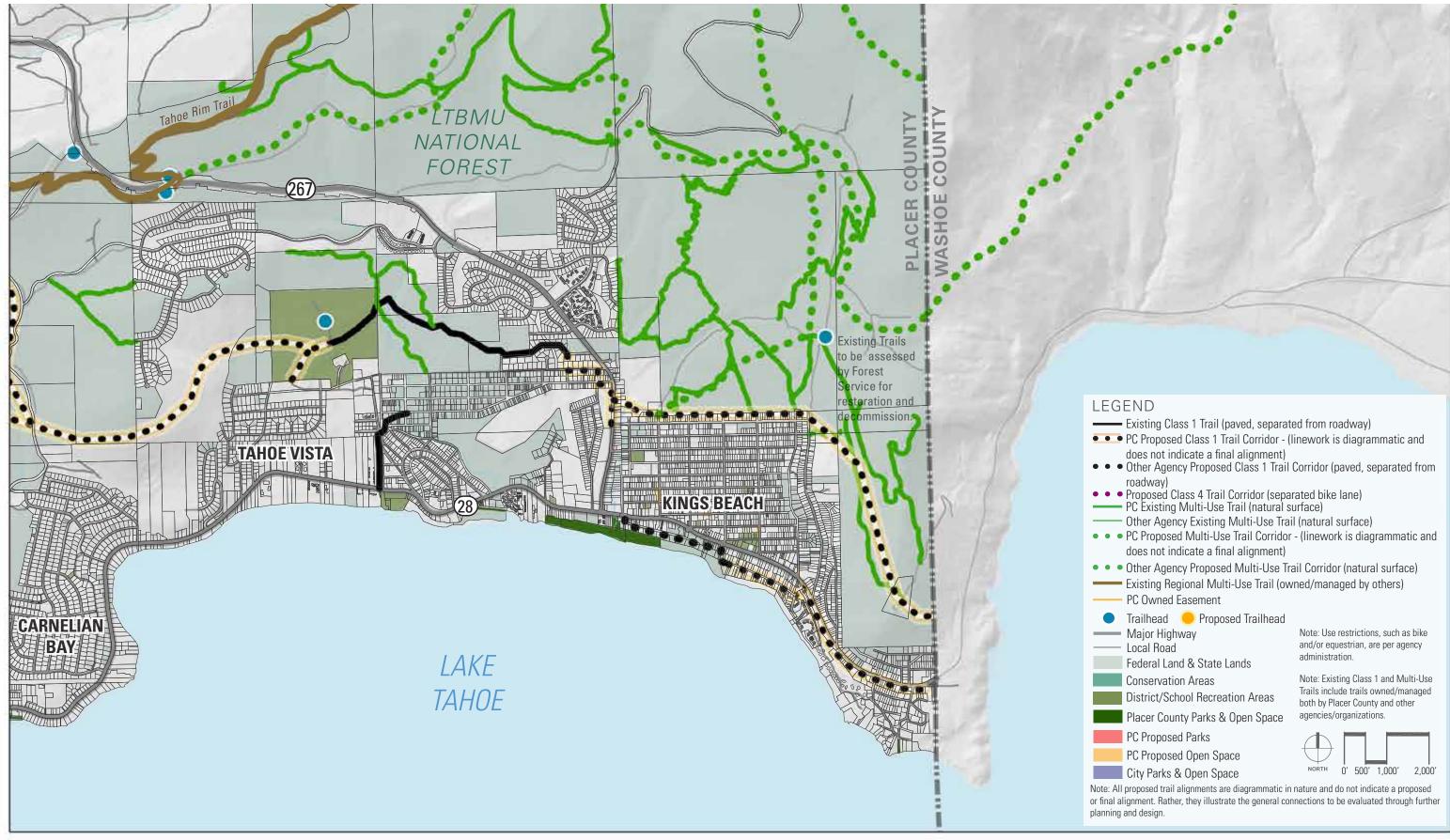




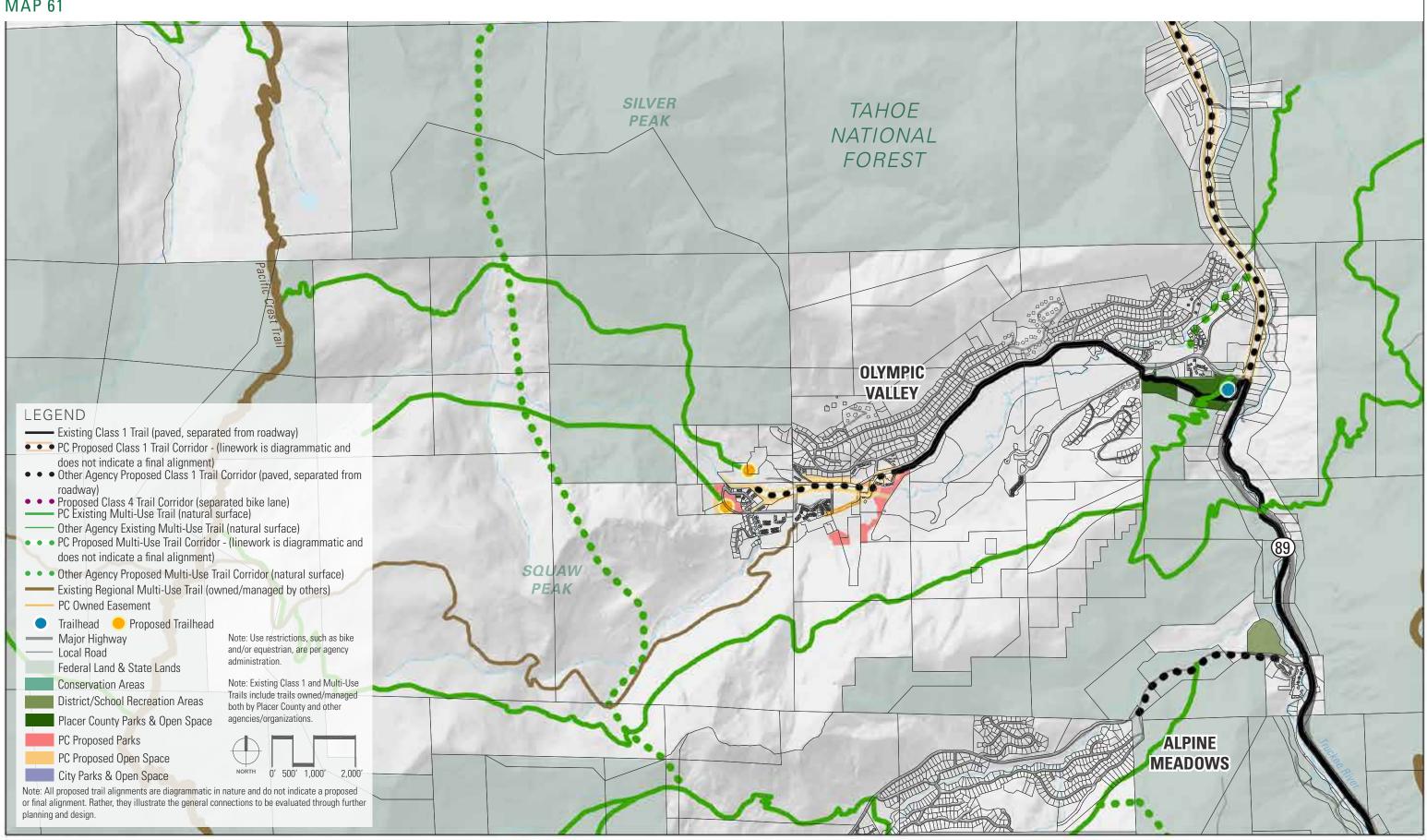


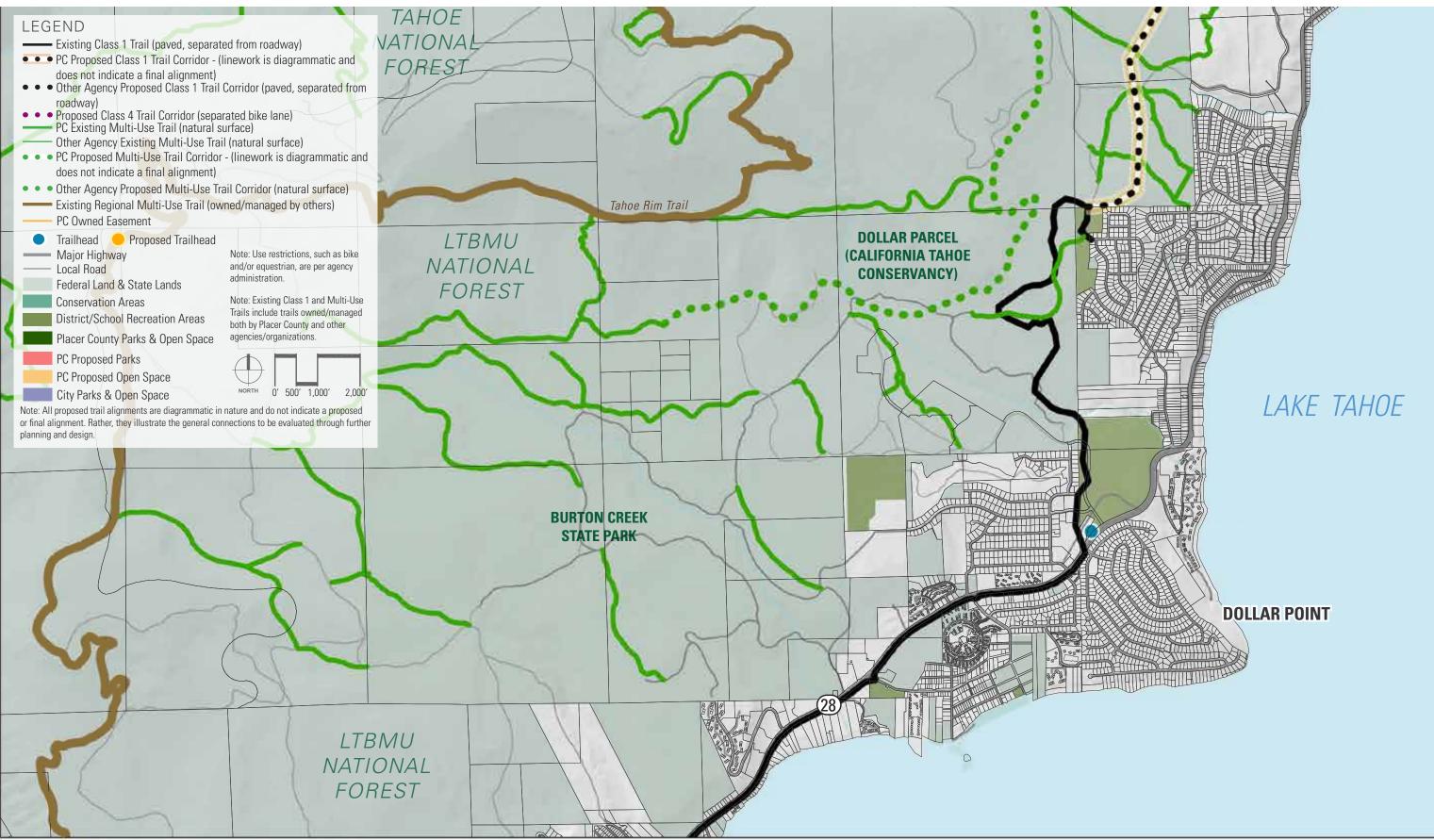
PARKS AND TRAILS MASTER PLAN: APPENDIX D 61



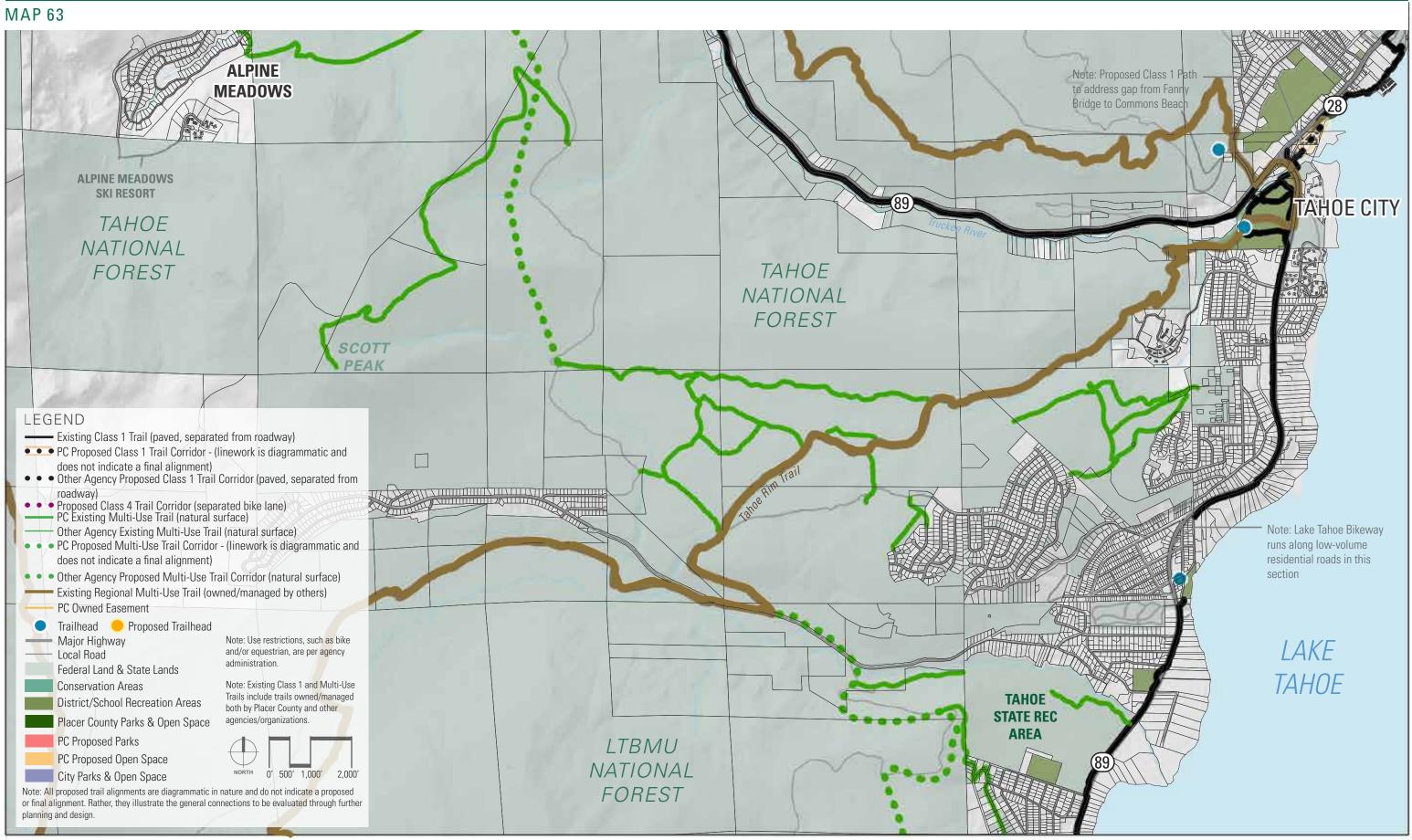


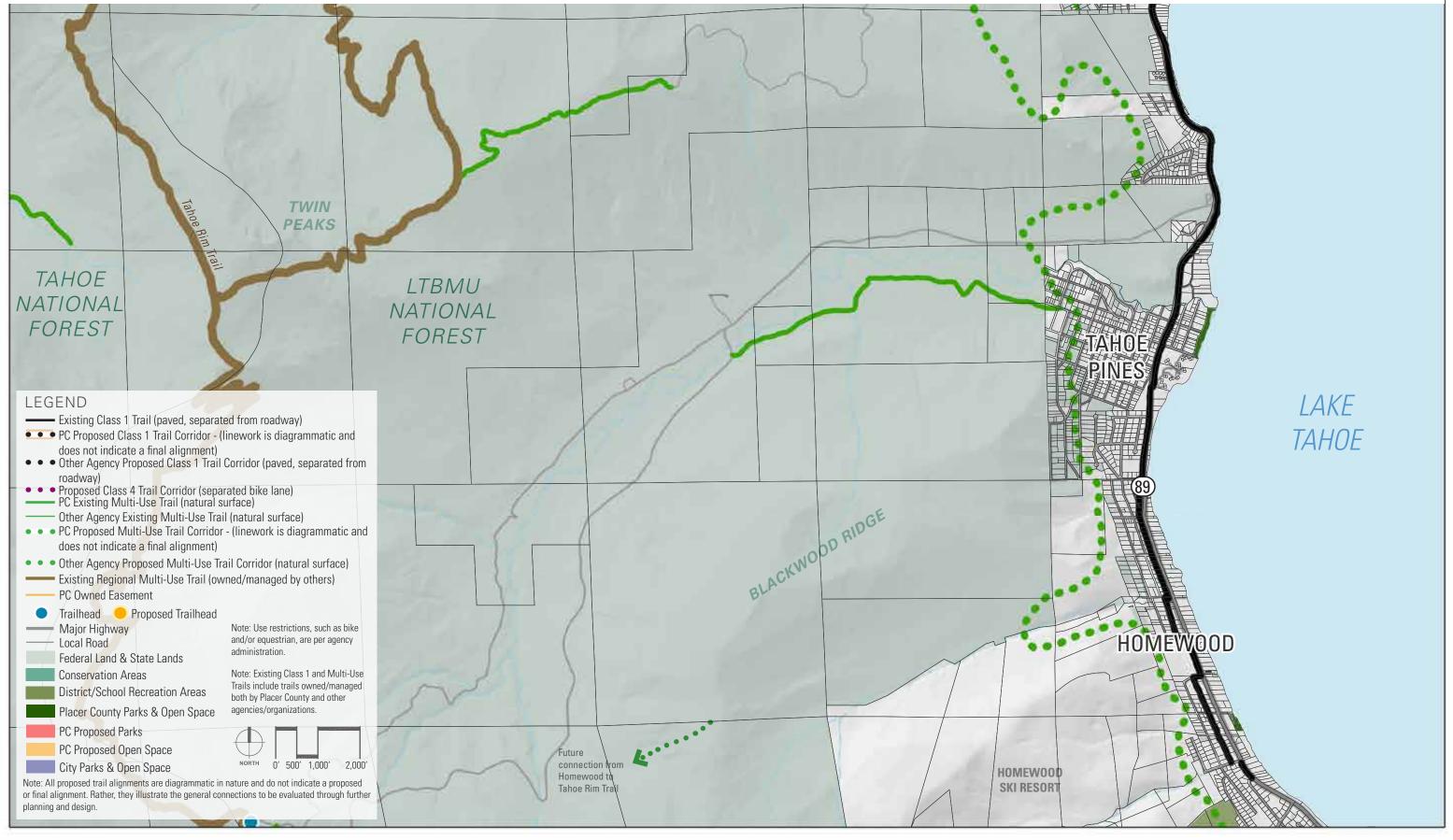
 Existing Class 1 Trail (paved, separated from roadway) PC Proposed Class 1 Trail Corridor - (linework is diagrammatic and does not indicate a final alignment) Other Agency Proposed Class 1 Trail Corridor (paved, separated from roadway) Proposed Class 4 Trail Corridor (separated bike lane) PC Existing Multi-Use Trail (natural surface) Other Agency Existing Multi-Use Trail (natural surface) PC Proposed Multi-Use Trail Corridor - (linework is diagrammatic and does not indicate a final alignment) 		
• • Other Agency Proposed Multi-Use Trail Corridor (natural surface)		
Existing Regional Multi-Use Trail (owned/managed by others)		
PC Owned Easement		
 Trailhead Proposed Trailhead Major Highway Local Road Federal Land & State Lands 	Note: Use restrictions, such as bike and/or equestrian, are per agency administration.	
Conservation Areas District/School Recreation Areas	Note: Existing Class 1 and Multi-Use Trails include trails owned/managed both by Placer County and other	
Placer County Parks & Open Space	agencies/organizations.	
PC Proposed Parks		
PC Proposed Open Space		
City Parks & Open Space NORTH 0' 500' 1,000' 2,000'		
Note: All proposed trail alignments are diagrammatic in nature and do not indicate a proposed or final alignment. Rather, they illustrate the general connections to be evaluated through further planning and design.		



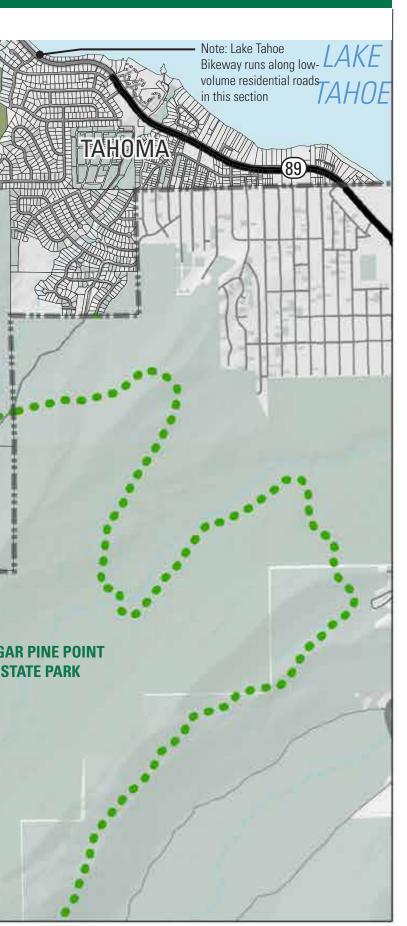


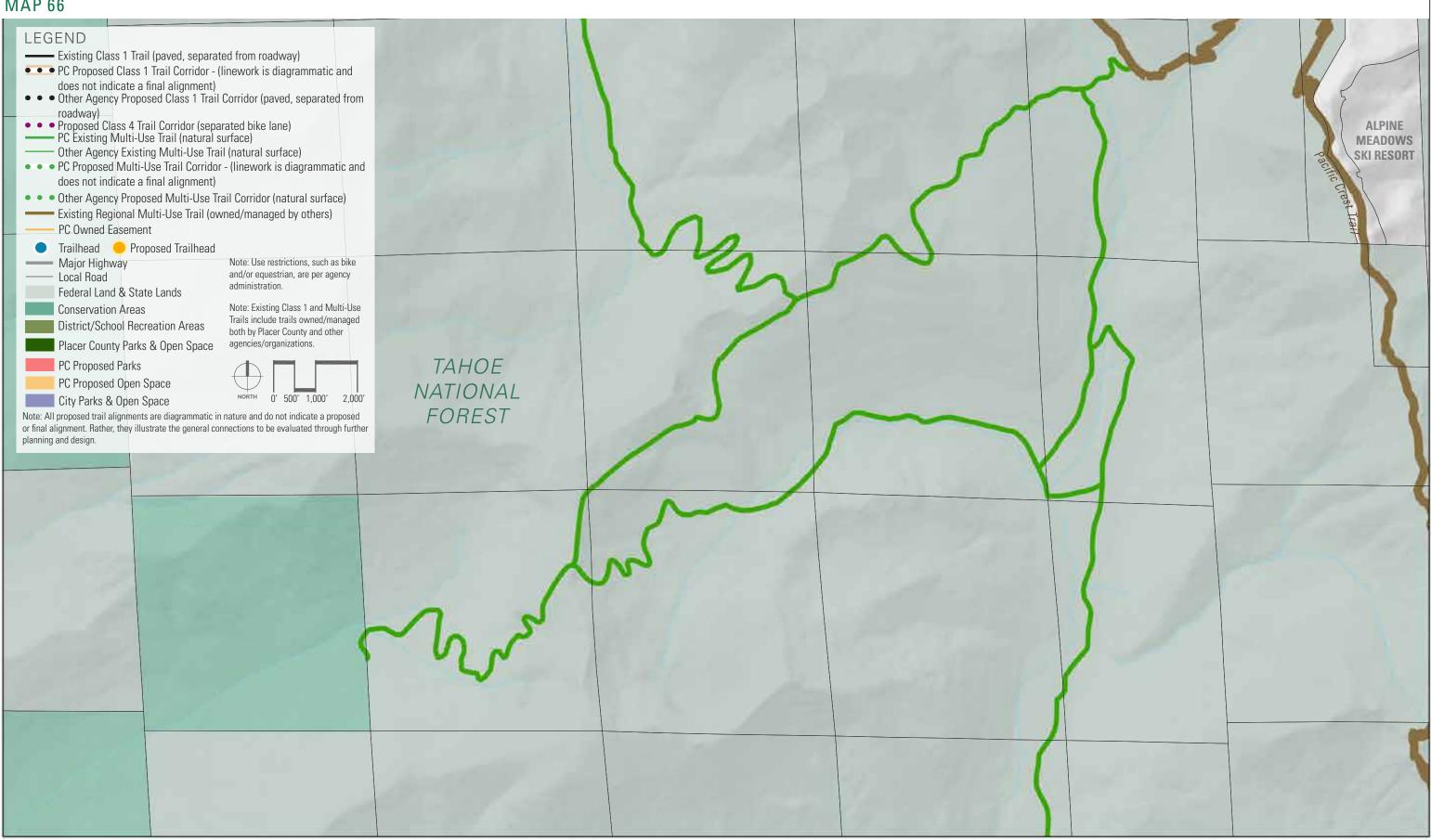




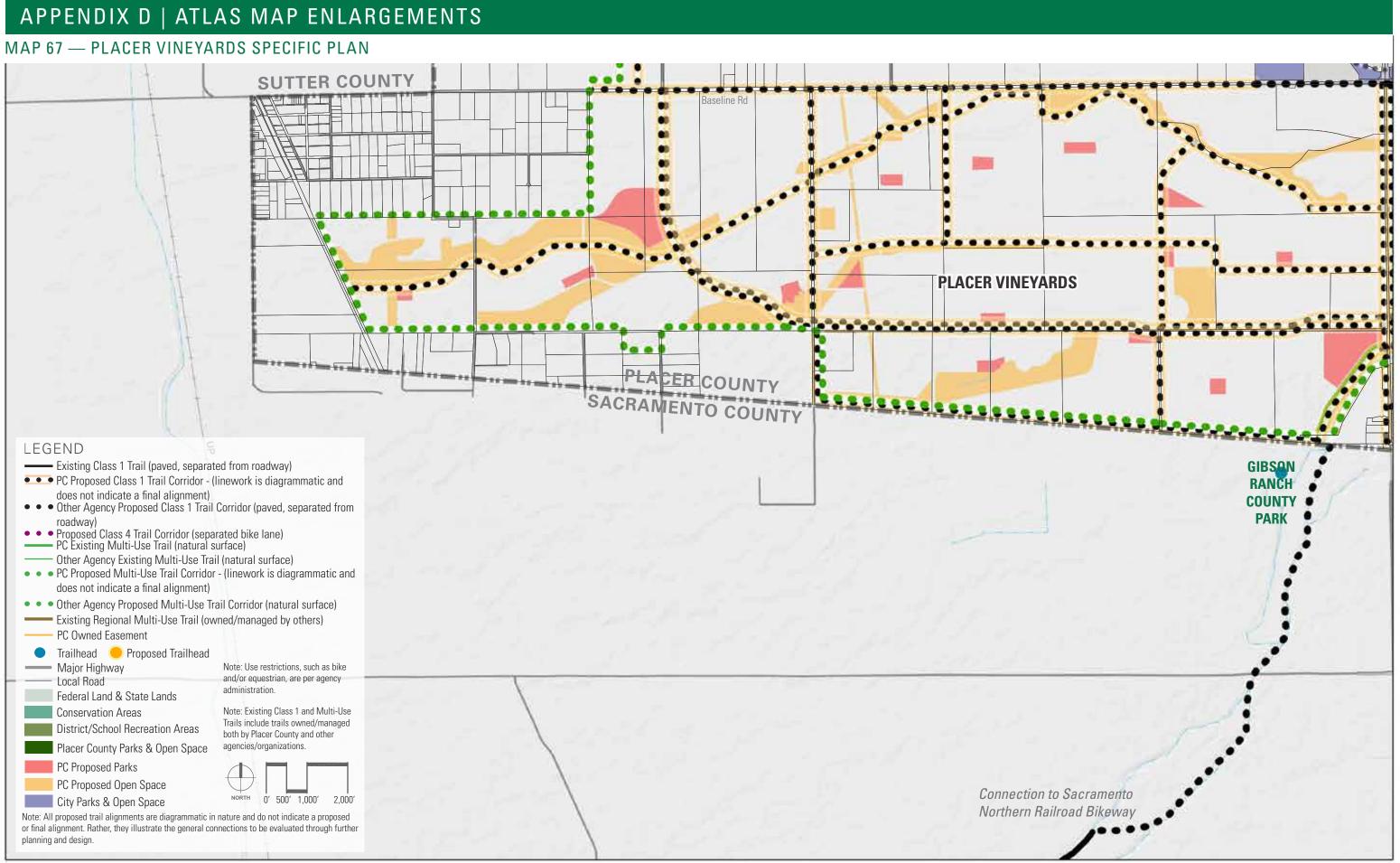


LEGEND	HOMEWOOD
Existing Class 1 Trail (paved, separated from roadway) •••• PC Proposed Class 1 Trail Corridor - (linework is diagrammatic and	SKI RESORT
does not indicate a final alignment)	
• • Other Agency Proposed Class 1 Trail Corridor (paved, separated from	
roadway) • • • Proposed Class 4 Trail Corridor (separated bike lane) PC Existing Multi-Use Trail (natural surface)	
PC Existing Multi-Use Irail (natural surface) Other Agency Existing Multi-Use Trail (natural surface)	
• • PC Proposed Multi-Use Trail Corridor - (linework is diagrammatic and	
does not indicate a final alignment)	Future connection 4
• • • Other Agency Proposed Multi-Use Trail Corridor (natural surface) Existing Regional Multi-Use Trail (owned/managed by others)	from Homewood to Tahoe Rim Trail
PC Owned Easement	
Trailhead – Proposed Trailhead	
Major Highway Note: Use restrictions, such as bike and/or equestrian, are per agency	\land LTBMU \land \land
Federal Land & State Lands	NATIONAL \
Conservation Areas District (School Respection Areas District (School Respection Areas	FOREST
both by Placer County and other	
Placer County Parks & Open Space agencies/organizations.	
PC Proposed Parks PC Proposed Open Space	
City Parks & Open Space	
Note: All proposed trail alignments are diagrammatic in nature and do not indicate a proposed	
or final alignment. Rather, they illustrate the general connections to be evaluated through furthe planning and design.	
	SUGA
	ST ST
acific Crest Trail	
	DORADO COUNTY
	DONADO OCONTI

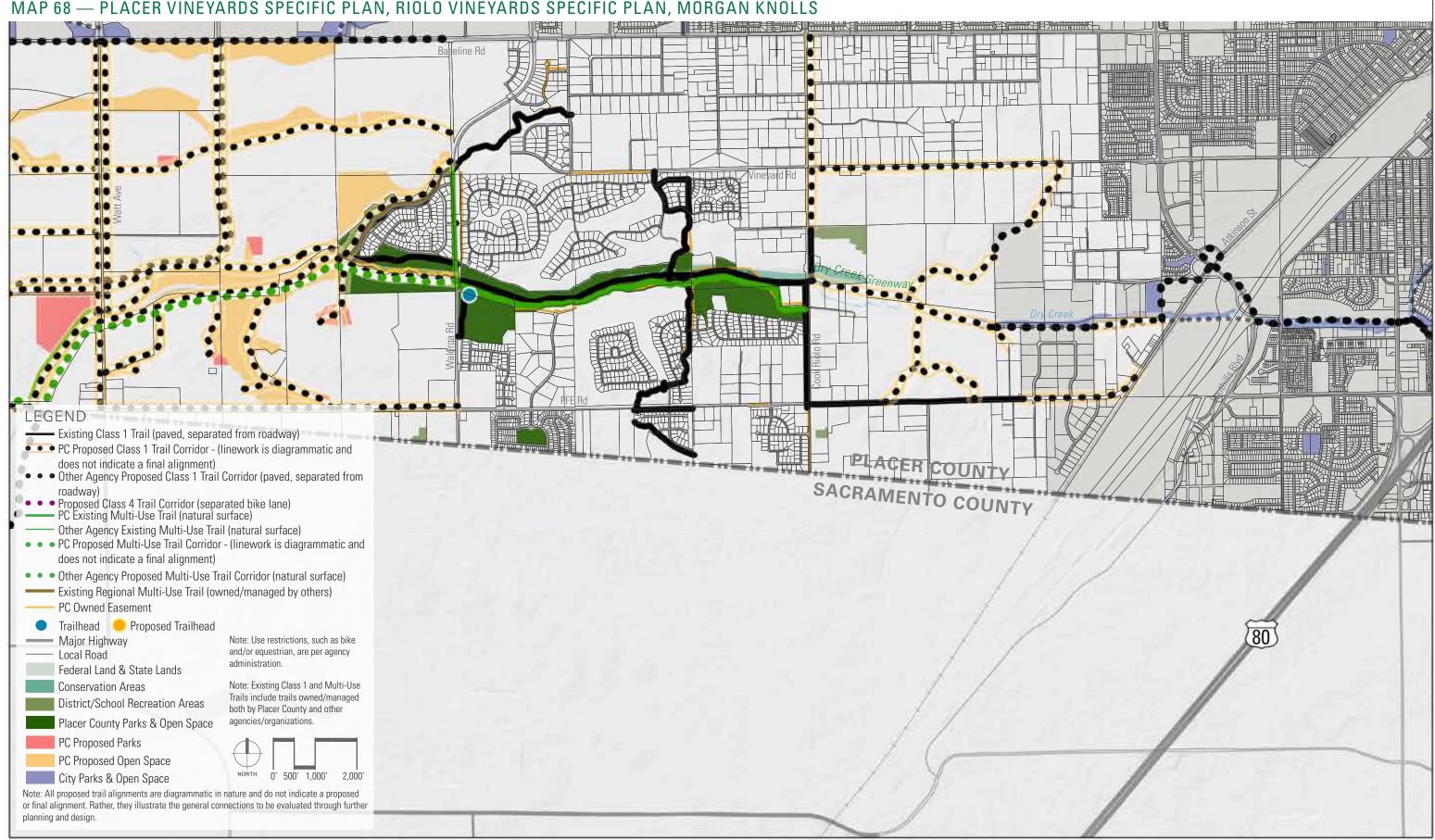




PARKS AND TRAILS MASTER PLAN: APPENDIX D 69



MAP 68 — PLACER VINEYARDS SPECIFIC PLAN, RIOLO VINEYARDS SPECIFIC PLAN, MORGAN KNOLLS

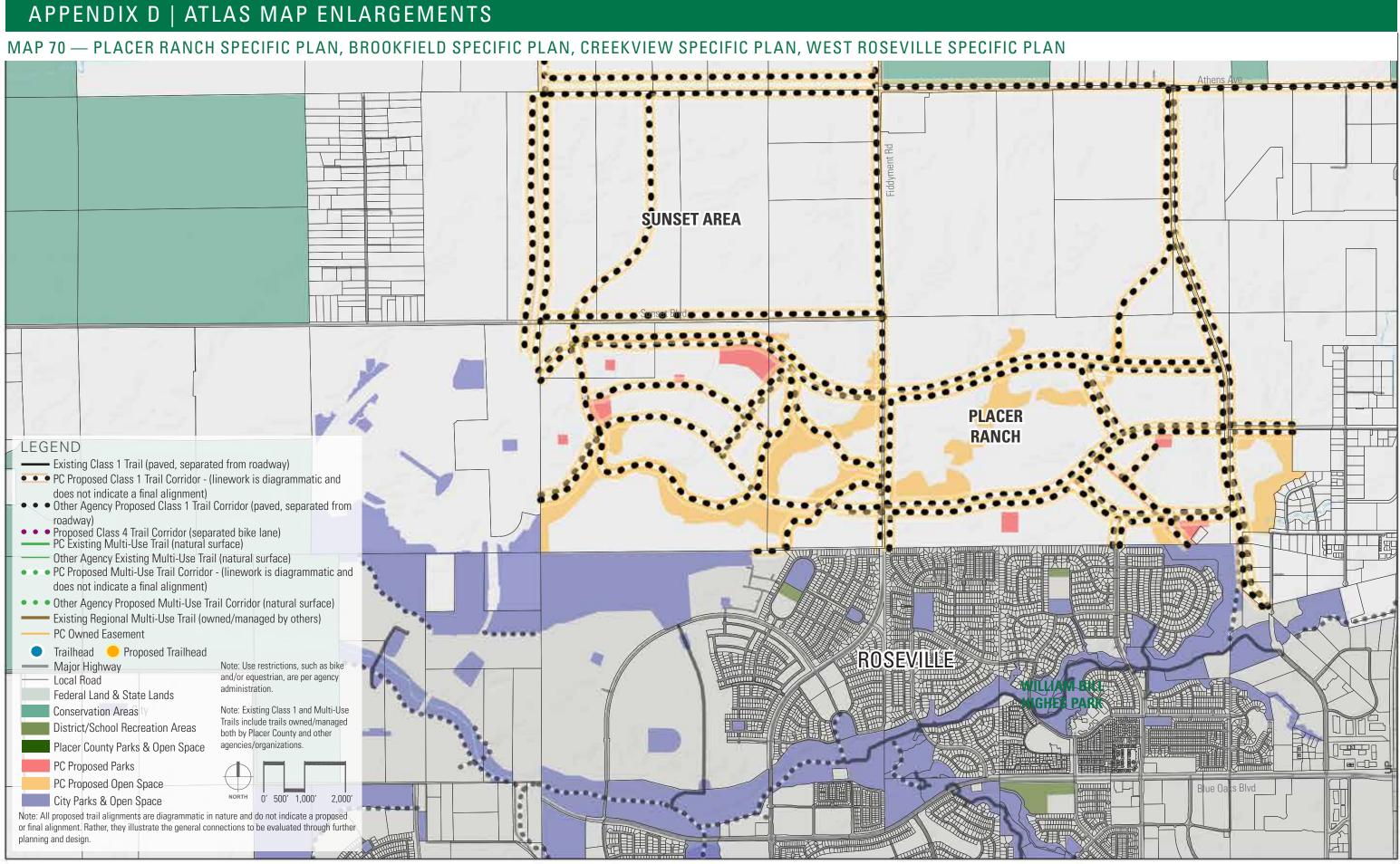


MAP 69 — WEST ROSEVILLE SPECIFIC PLAN, REGIONAL UNIVERSITY, SIERRA VISTA SPECIFIC PLAN

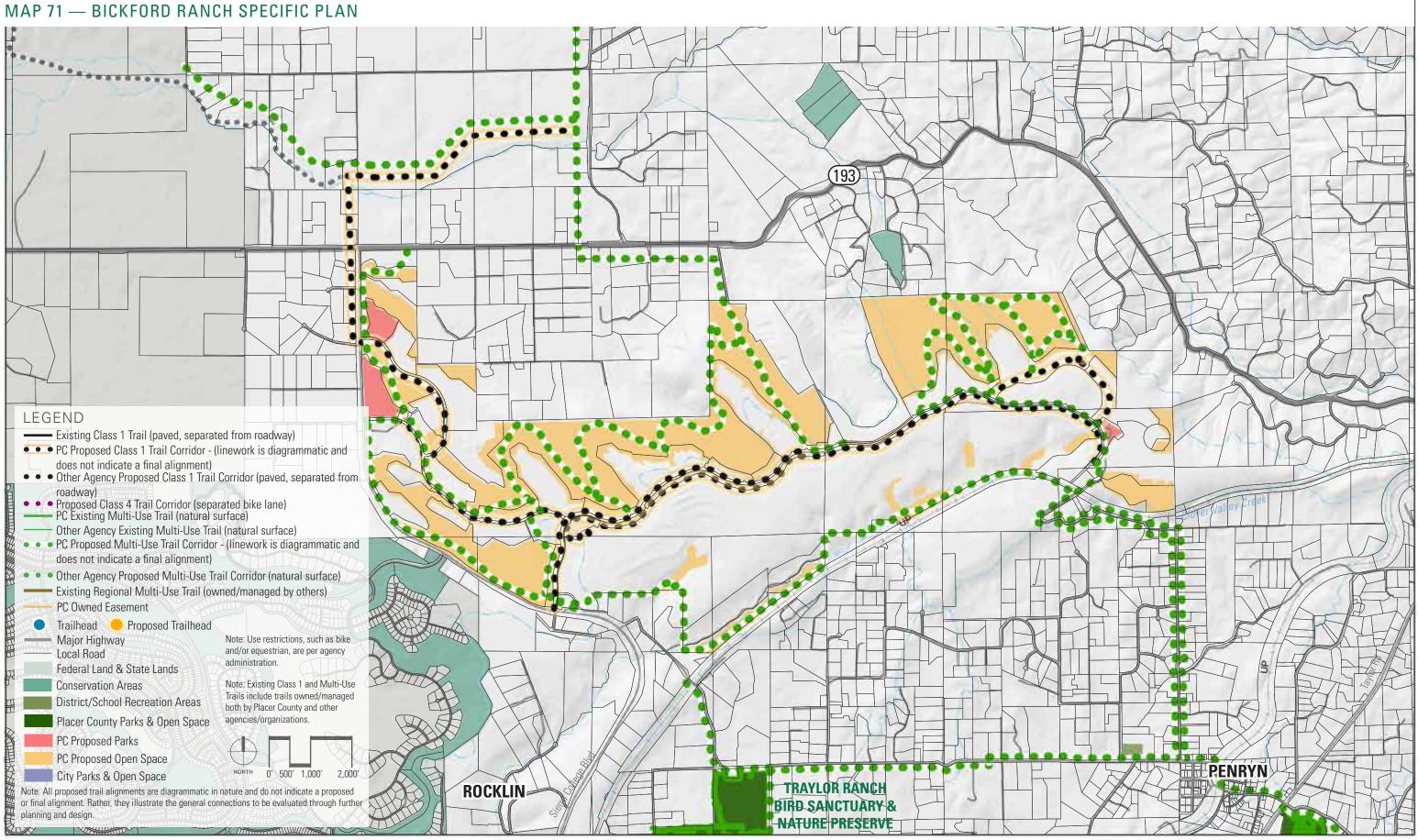


72 COUNTY OF PLACER

	P			
{USEVILLE				
LEGEND				
Existing Class 1 Trail (paved, separate				
PC Proposed Class 1 Trail Corridor - (li	nework is diagrammatic and			
 does not indicate a final alignment) Other Agency Proposed Class 1 Trail C 	Corridor (paved, separated from 🔊			
 roadway) Proposed Class 4 Trail Corridor (separation) 	ated bika lana)			
PC Existing Multi-Use Trail (natural su	irface)			
Other Agency Existing Multi-Use Trail				
 PC Proposed Multi-Use Trail Corridor does not indicate a final alignment) 	- (Intework is diagrammatic and			
• • Other Agency Proposed Multi-Use Tra	il Corridor (natural surface)			
Existing Regional Multi-Use Trail (owned/managed by others)				
PC Owned Easement				
 Trailhead Proposed Trailhead Major Highway 	Note: Use restrictions, such as bike			
Local Road	and/or equestrian, are per agency administration.			
Federal Land & State Lands				
Conservation Areas District/School Recreation Areas	Note: Existing Class 1 and Multi-Use Trails include trails owned/managed			
Placer County Parks & Open Space	both by Placer County and other agencies/organizations.			
PC Proposed Parks				
PC Proposed Open Space				
City Parks & Open Space	NORTH 0' 500' 1,000' 2,000'			
Note: All proposed trail alignments are diagrammatic in r				
or final alignment. Rather, they illustrate the general conr planning and design.	nections to be evaluated through further			



PARKS AND TRAILS MASTER PLAN: APPENDIX D 73



MAP 72 — THE VILLAGE AT OLYMPIC VALLEY SPECIFIC PLAN

